

# WEST VALLEY WATER DISTRICT 855 W. Base Line Road, Rialto, CA 92376 PH: (909) 875-1804 FAX: (909) 875-1849

# ENGINEERING, OPERATIONS AND PLANNING COMMITTEE MEETING AGENDA

# WEDNESDAY, JULY 13, 2022 - 6:00 PM

**NOTICE IS HEREBY GIVEN** that West Valley Water District has called a meeting of the Engineering, Operations and Planning Committee to meet in the Administrative Conference Room, 855 W. Base Line Road, Rialto, CA 92376.

<u>Teleconference Notice</u>: In effort to prevent the spread of COVID-19 (Coronavirus), and in accordance with the Governor's Executive Order N-29-20 and the order of the County of San Bernardino dated March 17, 2020, there will be no public location for attending this Committee Meeting in person. Members of the public may listen and provide public comment via telephone by calling the following number and access code: (888) 475-4499, Access Code: 840-293-7790 or you may join the meeting using Zoom by clicking this link: <a href="https://us02web.zoom.us/j/8402937790">https://us02web.zoom.us/j/8402937790</a>. Public comment may also be submitted via email to <a href="mailto:administration@wvwd.org">administration@wvwd.org</a>. If you require additional assistance, please contact the Executive Assistant at <a href="mailto:administration@wvwd.org">administration@wvwd.org</a>.

# **BOARD OF DIRECTORS**

Director, Greg Young, (Chair) Director, Angela Garcia

# 1. CONVENE MEETING

# 2. PUBLIC PARTICIPATION

The public may address the Board on matters within its jurisdiction. Speakers are requested to keep their comments to no more than three (3) minutes. However, the Board of Directors is prohibited by State Law to take action on items not included on the printed agenda.

### 3. DISCUSSION ITEMS

- a. General Updates to Engineering Committee
- **b.** Consider a Water System Infrastructure Installation and Conveyance Agreement with Lennar Homes of California, LLC for River Ranch Well 4A. (Page No. 3)

- **c.** Consider a Water System Infrastructure Installation and Conveyance Agreement with Lennar Homes of California, LLC for River Ranch Well 5A. (Page No. 26)
- **d.** Consider a Grant of Easement from AG EHC II (LEN) CA 2 L.P., for Gardens at the Arboretum Tract 20362 Lot 5. (Page No. 49)
- e. Consider a Grant of Easement from AG EHC II (LEN) CA 2 L.P., for Gardens at the Arboretum Tract 20362 Lot 6. (Page No. 66)
- **f.** Consider a Grant of Easement from AG EHC II (LEN) CA 2 L.P., for Gardens at the Arboretum Tract 20363. (Page No. 81)
- **g.** Consider a Grant of Easement from AG EHC II (LEN) CA 2 L.P., for Gardens at the Arboretum Tract 20364. (Page No. 91)
- **h.** Consider a Grant of Easement from AG Essential Housing CA 4, L.P., for River Ranch Tract 20204. (Page No. 101)
- i. Consider Easement Recordation of Parcel Map No. 20530 from the City of Fontana to West Valley Water District. (Page 112)
- j. Consider a Reimbursement Agreement with Union Pacific Railroad Company. (Page No. 119)
- **k.** Construction Water Fee Adequacy. (Page No. 129)
- 1. Topographic Services for Cactus Avenue Pipeline Project. (Page No. 142)
- m. Server and Software Upgrade for Supervisory Control and Data Acquisition (SCADA) System. (Page No. 182)
- **n.** Booster Pump to Improve the Water Pressure for a Customer in a Remote Area. (Page No. 191)

# 4. ADJOURN

### **DECLARATION OF POSTING:**

I declare under penalty of perjury, that I am employed by the West Valley Water District and posted the foregoing Engineering, Operations and Planning Committee Agenda at the District Offices on July 8, 2022.

Lizett Santoro, Engineering Specialist II



# BOARD OF DIRECTORS ENGINEERING, OPERATIONS AND PLANNING COMMITTEE STAFF REPORT

DATE: July 13, 2022

TO: Engineering, Operations and Planning Committee

FROM: Van Jew, Acting General Manager

SUBJECT: CONSIDER A WATER SYSTEM INFRASTRUCTURE INSTALLATION

AND CONVEYANCE AGREEMENT WITH LENNAR HOMES OF

CALIFORNIA, LLC FOR RIVER RANCH WELL 4A

# **BACKGROUND:**

Lennar Homes of California, LLC. ("Developer") is the owner of land located north of Sycamore Avenue, east of Country Club Drive and west of Oakdale Avenue in the City of Rialto, known as the River Ranch. The Developer has subdivided the land into multiple tracts to be developed into single family residential homes within River Ranch. The West Valley Water District ("District") owns and operates several well sites including Well 4A within the River Ranch development which the Developer is responsible for reconnecting into the newly constructed well supply line. Well 4A must be reconnected into the well supply line in order to provide water to the Zone 4 service area.

# **DISCUSSION:**

The District and the Developer wish to enter into a Developer-Installed Water System Infrastructure Installation and Conveyance Agreement ("Agreement") to construct the water facilities needed to connect this well into the well supply line. This Agreement outlines the responsibilities of the Developer in constructing facilities, including insurance, indemnification and bonding requirements as well as conveyance and acceptance of the water system by the District. Attached as Exhibit A is a copy of the Water System Infrastructure Installation and Conveyance Agreement for this development.

# **FISCAL IMPACT:**

No fiscal impact to the District.

# **STAFF RECOMMENDATION:**

Staff recommends that the Committee forward a recommendation to the Board of Directors to authorize entering into a Water System Infrastructure Installation and Conveyance Agreement with Lennar Homes of California, LLC pertaining to River Ranch Well 4A.

Respectfully Submitted,



Van Jew, Acting General Manager

DG:ls

# **ATTACHMENT(S)**:

1. Exhibit A - Water System Infrastructure Installation Agreement

# **EXHIBIT A**

# WATER SYSTEM INFRASTRUCTURE INSTALLATION AND CONVEYANCE AGREEMENT

This water system infrastructure installation and conveyance agreement ("Agreement") is entered into and effective as of <u>July 21, 2022</u>, by and between LENNAR HOMES OF CALIFORNIA, LLC ("Developer"), and WEST VALLEY WATER DISTRICT ("District") who agree as follows:

The Developer is the owner of certain land described as **TRACT 20205** and as more fully (or further) shown on <u>Exhibit "A"</u>. In developing this land, the Developer is desirous of obtaining a public water supply adequate for domestic uses and public fire protection purposes and is desirous of integrating that water system into the District's public water system.

In order to provide facilities for a water supply to said land, it is the intention of the parties to this Agreement that the Developer shall furnish and install those water mains, fire hydrants, service laterals, water meters and valves, valve boxes, and all other appurtenant fittings and facilities required for a complete water system to serve the land shown on <u>Exhibit "A"</u>.

In order to implement the foregoing and in consideration of the terms and conditions herein contained, the parties further agree as follows:

# 1. DESIGN

- 1.1. Developer shall design and construct, at the Developer's own expense, the water facilities and appurtenances required to serve the development in accordance with final District-approved plans known as **WELL 4A IMPROVEMENTS TRACT NUMBER 20205**, as approved and provided at a later date attached herein as <u>Exhibit "B"</u> and in accordance with District-approved design standards and specifications, and the terms and conditions of this Agreement.
- 1.2. The water system design shall be by a Professional Engineer registered in the State of California, and in accordance with the District's most recent Rules and Regulations (the "Rules and Regulations"), the District's Standards for Domestic Water Facilities and Standard Drawings herein included by reference, all applicable District ordinances and policies and all City, County of San Bernardino, State of California, and Federal laws, ordinances, rules, regulations, codes and other legal requirements of all government bodies having jurisdiction over said construction and property (all of the foregoing requirements in this paragraph being collectively referred to herein at times as "Legal Requirements").
- 1.3. The District, at Developer's expense, shall review Developer's plans for the purpose of ensuring the adequacy of the design and conformance with the District's standards and specifications. The District reserves the right to add, delete, modify, change or amend any or all the plans and specifications.
- 1.4. In the event that the property to be developed includes multiple residential, condominiums, commercial or industrial uses, all site plans, grading plans, and any available plumbing plot plans shall be furnished to the District by Developer.

1.5. The District makes no warranties as to the correctness, accuracy or completeness of the plans and specifications. The accuracy, adequacy, suitability, and correctness of the water system design shall be the sole responsibility of the Developer.

# 2. CONSTRUCTION

- 2.1. Developer shall perform, or caused to be performed, all construction of the water system infrastructure installation pursuant to the approved water system plans, and all Legal Requirements.
- 2.2 The performance of this Agreement shall commence within ninety (90) calendar days from the date of this Agreement and shall be completed within one (1) year from the estimated construction start date.
- 2.3. Time is of the essence in this Agreement; provided that, in the event good cause is shown therefore, the general manager of the District ("General Manager") may extend the time for completion of the water system installation. Any such extension may be granted without the notice to Developer's surety, and extensions so granted shall not relieve the surety's liability on the bond to secure faithful performance of this Agreement. The General Manager shall be the sole and final judge as to whether or not good cause has been shown to entitle Developer to an extension.
- 2.4. The Developer and its contractor and subcontractors shall attend a preconstruction meeting with the District at the District's headquarters no less than five (5) working days prior to commencement of construction.
- 2.5. No work on water facilities shall commence prior to the completion of all required curbs and gutters.

# 3. LICENSES AND PERMITS

- 3.1. Developer, and all of Developer's contractors and subcontractors warrants it possesses, or shall obtain, and maintain during the term of this Agreement any and all licenses, permits, qualifications, insurance and approval of whatever nature that are legally required of Developer, its contractors, and all subcontractors to practice its profession, skill or business.
- 3.2. The work to be performed under this Agreement, except meter installations, shall be performed by Developer, or a contractor or subcontractor who is pre-approved by the District and is licensed under the laws of the State of California in the specialty Class of "C-34" Pipeline or Class "A" General Engineering. A copy of the contract between Developer and the selected pre-approved contractor and all subcontractors shall be submitted to the District for review and approval.
- 3.3. Excavation/resurfacing permits shall be secured by Developer at Developer's expense. Permits/easements to install, maintain and operate water system facilities in private property shall be secured by Developer at Developer's own expense prior to construction.

3.4. Developer shall, at Developer's own expense, be responsible for obtaining and adhering to a National Pollution Discharge Elimination System (NPDES) permit from the Regional Water Quality Board as required for construction or pipeline flushing and disinfection.

# 4. INSURANCE REQUIREMENTS

- 4.1. The following insurance requirements have been adopted by the District and shall be applicable to this Agreement. These requirements supersede the insurance requirements set forth in any other reference of the District, and to the extent of any conflict, the specified requirements herein shall prevail.
- 4.2. Developer shall ensure that Developer's contractors conform to the following insurance requirements and that all required documents are submitted to the District at the time of Agreement submittal: Developer shall ensure that its contractors and all subcontractors shall purchase and maintain insurance in amounts equal to the requirements set forth in (a) through (d) below, and shall not commence work under this Agreement until all insurance required under this heading is obtained in a form acceptable to the District, nor shall Developer allow any contractor or subcontractor to commence construction pursuant to a contract or subcontract until all insurance required of the contractor and any subcontractors has been obtained.
- a. <u>General Liability</u>: Developer shall ensure that its contractor and all subcontractors shall maintain during the life of this Agreement, a standard form of either Comprehensive General Liability insurance or Commercial General Liability insurance ("General Liability Insurance") providing the following minimum limits of liability: Combined single limit of \$1.0 million per occurrence for bodily injury, including death, personal injury, and property damage with \$2.0 million minimum aggregate, separate for this project as evidenced by endorsement. The insurance shall include coverage for each of the following hazards: Premises-Operations; Owners and Contractors Protective; Broad Form Property Damage contractual for Specific Contract; Severability of Interest or Cross-Liability; XCU Hazards; and Personal Injury With the "Employee" Exclusive Deleted.
- b. <u>Automotive/Vehicle Liability Insurance</u>: Developer shall ensure that its contractor and all subcontractors shall maintain a policy of automotive/vehicle liability insurance on a commercial auto liability form covering owned, non-owned and hired automobiles providing the following minimum limits of liability: Combined single limit of liability of \$1.0 million per accident for Bodily Injury, Death and Property Damage ("Automotive/Vehicle Liability Insurance").
- c. <u>Workers' Compensation Insurance</u>: Developer shall ensure that its contractor and all subcontractors shall provide such workers' compensation insurance with statutory minimum amounts of coverage, as required by the California *Labor Code* and other applicable law, and including employer's liability insurance with a minimum limit of \$1,000,000.00 ("Workers' Compensation Insurance"). Such Workers' Compensation Insurance shall be endorsed to provide for a waiver of subrogation against the District.
- d. <u>Excess Liability</u>: Developer shall ensure that its contractor and all subcontractors shall provide a policy providing excess coverage in a face amount necessary when

combined with the primary insurance, to equal the minimum requirements for General Liability Insurance and Automotive/Vehicle Liability Insurance.

- 4.3. The insurances provided for in Section 4.2 and its subsections above are subject to all of the following conditions:
- a. The insurance shall be issued and underwritten by insurance companies acceptable to the District, and shall be licensed by the State of California to do business on the lines of insurance specified. The insurers must also have an "A-" Policyholder's rating" and a "financial rating" of at least Class VII in accordance with the most current A.M. Best's Rating Guide.
- b. Developer's contractor and subcontractors may satisfy the limit requirements in a single policy or multiple policies. Any such additional policies written as excess insurance shall not provide any less coverage than that provided by the first or primary policy.
- c. Any costs associated with a self-insured program, deductibles, or premium rating programs that determine premium based on loss experience shall be for the account of Developer, Developer's contractor and subcontractors, and the District shall not be required to participate in any such loss. If any such programs exist, Developer, Developer's contractor and subcontractors, agree to protect and defend the District in the same manner as if such cost provisions were not applicable.
- d. Developer shall ensure that its contractor and all subcontractors shall have presented at the time of execution of the Agreement, the original policies of insurance and a certificate of insurance naming the District as the certificate holder and that such coverage is in force and complies with the terms and conditions outlined herein.
- e. If an insurance policy contains a general policy aggregate of less than the minimum limits specified, then the policy coverage shall be written with limits applicable solely to this Agreement, as specified, and shall not be reduced by or impaired by any other claims arising against Developer. These policy limits shall be set forth by separate endorsement to the policy.
- 4.4. Each such policy of General Liability Insurance and Automotive/Vehicle Liability Insurance shall contain endorsements providing the following:
- a. The District, their board members, officers, agents, employees, consultants, and engineers, are hereby declared to be additional insureds under the terms of this policy, but only with respect to the operations of the Developer at or upon any of the premises of the District in connection with the Agreement with the District, or acts or omissions of the additional insureds in connection with, but limited to its general supervision or inspection of said operations and save for any claims arising from the sole negligence or sole willful misconduct the District.
- b. No policy shall be canceled, limited, materially altered, or non-renewed by the insurer until thirty (30) days after receipt by the District of a written notice of such cancellation or reduction in coverage.
- c. This insurance policy is primary insurance and no insurance held or owned by the designated additional insureds shall be called upon to cover a loss under this policy.

# 5. BONDING REQUIREMENTS

- 5.1. Developer shall provide a Contractor's proposal based on the District approved water system plans. The Developer will provide a Contractor's proposal and will be submitted to the District for review and approval at a later date (Exhibit "C"), and shall be used as the basis for bonding requirements for the water system described in the plans provided to the District by the Developer and approved for construction by the District.
- 5.2. Performance Bond: The Contractor's proposal from the Developer for WELL 4A IMPROVEMENTS TRACT NUMBER 20205, is TBD –DEVELOPER WILL PROVIDE BOND AMOUNT AT A LATER DATE DOLLARS and 00/100 (\$0.00). Developer shall and by this Agreement does guarantee the Developer's faithful performance of this Agreement and all of its terms and conditions. The Developer shall provide the District with a performance bond from a surety institution licensed by the State of California and authorized to do and doing business in said State, valid and renewable until such improvements are accepted by the District. The performance bond shall be in the amount of DEVELOPER WILL PROVIDE BOND AMOUNT AT A LATER DATE TBD DOLLARS and 00/100 (\$0.00) equal to 100 percent of the approved Developer's estimate.
- 5.3. Warranty Bond: The Developer's pre-approved contractor shall furnish a two-year warranty bond for all work completed in accordance with the approved plans. The approved plans will be provided at a later date (Exhibit "B"). Before District's acceptance of the completed water facilities and appurtenances, such facilities and appurtenances shall be free from any and all liens and encumbrances and free from any and all defects in the materials or construction thereof. The two-year warranty shall be a warranty bond beginning on the date of acceptance of the water facilities by the District.

### 6. MATERIALS

6.1. The water system facilities to be installed pursuant to this Agreement shall become an extension of the distribution system of the District. All materials used must conform to District specifications for such materials pursuant to all applicable Legal Requirements.

### 7. NOTICES

- 7.1. All notices herein required shall be in writing, and delivered in person or sent by registered mail, postage prepaid.
  - 7.2. Notices required shall be given to the **District** addressed as follows:

WEST VALLEY WATER DISTRICT

Attn: General Manager Post Office Box 920 Rialto, CA 92377

RE: WELL 4A IMPROVEMENTS TRACT NUMBER 20205

7.3. Notices required shall be given to **Developer** addressed as follows:

LENNAR HOMES OF CALIFORNIA, LLC ATTENTION: RYAN COMBE 980 MONTECITO, SUITE 302 CORONA, CA

RE: WELL 4A IMPROVEMENTS TRACT NUMBER 20205

7.4. Notices required shall be given to **Surety** addressed as follows:

SURETY NAME:

**ADDRESS** 

RE: WELL 4A IMPROVEMENTS TRACT NUMBER 20205

- 7.5. Provided that any party or Surety may change such address by notice in writing to the other party, and thereafter, notices shall be addressed and transmitted to the new address.
- 7.6. The Developer or its contractor shall provide the District forty-eight (48) hours advance notice of request for inspection or testing.
  - 7.7. The District is closed on the holidays listed in Exhibit "D".

# 8. NOTICE TO PROCEED TO CONSTRUCT WATER SYSTEM FACILITIES

8.1. Upon acceptance of the insurance and aforementioned bonds in the amounts provided herein and approval by the District and upon payment of all applicable charges, the Agreement shall be signed by Developer and the District. The District shall return an original copy of the signed Agreement with a letter to Developer giving notice to proceed to construct the water system facilities.

# 9. INSPECTION

- 9.1. It is understood that the sole purpose and intent of the District's inspection and testing is to validate that the materials, workmanship, and construction of the water facilities are in compliance with the District-approved final plans, the District's Rules and Regulations, the Standards for Domestic Water Facilities, the Standard Drawings, and all other applicable District requirements. Developer acknowledges and represents that it assumes full and sole responsibility for the safety and management of the project.
- 9.2. Developer shall at all times maintain proper facilities and provide safe access for inspection by the District to all parts of the work and to the shops wherein the work is in preparation. Additionally, in connection with the performance of this Agreement, the District shall have the authority to enter the work site at any time for the purpose of identifying the existence of conditions, either actual or threatened, that may present a danger of hazard to any and all employees. Developer agrees that the District, in its sole authority and discretion, may order the immediate abatement of any and all conditions that may present an actual or threatened danger or hazard to any and all employees at the work site. Furthermore, Developer acknowledges the provisions of California *Labor Code* Section 6400 et seq., which requires that employers shall

furnish employment and a place of employment that is safe and healthful for all employees working therein. In the event the District identifies the existence of any condition that presents an actual or threatened danger or hazard to any or all employees at the work site, the District is hereby authorized to order an immediate abatement of that condition.

- 9.3. All work and materials shall be subject to inspection, testing, and acceptance by the District at Developer's expense. In the event Developer arranges to have materials fabricated for the project, Developer may be required to arrange for the District to inspect that material during fabrication at Developer's expense.
- 9.4. All material fabrications shall be preapproved by the District and must conform to District standards and specifications.
- 9.5. The District's inspectors shall have full, unlimited access to perform continuous inspection and have the authority to stop work at any time, by written notice, without any liability whatsoever to the District, if, in the inspectors' judgment, the work called for by this Agreement, or the District approved plans, or the specifications is not being installed or performed in a satisfactory and workmanlike manner according to District's standards and specifications and/or in the event the materials do not comply with the District's standards and specifications.
- 9.6. Final acceptance of all material to be purchased or fabricated by Developer under this Agreement shall be made only with the prior approval of the District. Approval by the District, however, shall not operate to relieve the material supplier or Developer of any guarantees, warranties, or the duty of compliance with any of the requirements of the approved plans and specifications or of this Agreement. All construction pursuant to this Agreement shall be inspected pursuant for conformity with District requirements. Developer shall pay actual costs for inspections.

# 10. TESTING AND DISINFECTION

10.1. All water system facilities and components constructed pursuant to this Agreement shall adhere to all requirements for testing, disinfection, and flushing pursuant to District standards and Legal Requirements.

# 11. RELOCATIONS, RECONSTRUCTIONS, AND DAMAGES

11.1. Developer accepts the responsibility for and the costs occasioned by any reconstruction, relocation, damages to, or changes of water services or facilities caused or contributed to directly or indirectly by any subsequent changes in the location of any of said facilities or water meters or water services.

# 12. AS-CONSTRUCTED DOCUMENTATION

12.1. In order for the District to accept the facilities, Developer shall provide all required documentation as specified in the Standards for Domestic Water Facilities, including As-Built drawings.

# 13. INDEMNIFICATION

- 13.1. Developer hereby agrees to and shall protect, defend, indemnify and hold the District and its board members, officers, agents, employees, and engineers free and harmless from any and all liability losses, damages, claims, liens, demands and cause of action of every kind and character including, but not limited to, the amounts of judgments, penalties, interests, court costs, attorney's/legal fees, and all other expenses incurred by the District arising in favor of any party, including claims, liens, debts, demands for lost wages or compensation, personal injuries, including employees or the District, death or damages to property (including property of the District) and without limitation by enumeration, all other claims or demands of every character occurring or in any way incident to, in connection with or arising directly or indirectly out of the obligations herein undertaken or out of the operations conducted by Developer save and except claims or litigation arising through the sole negligence or sole willful misconduct of the District or the District's agents and employees. Developer shall investigate, handle, respond to, provide defense for and defend any such claims, demand, or suit at the sole expense of Developer even if the claim or claims alleged are groundless, false or fraudulent. Developer agrees to, and shall defend the District and its members, directors, officers, agents, employees, and engineers from any suits or actions at law or in equity for damages caused, or alleged to have been caused, by reason of any of the aforesaid operations, provided as follows:
- a. That the District does not and shall not waive any rights against Developer which it may have by reason of the aforesaid hold harmless agreement, because of the acceptance by the District, or the deposit with District by Developer, or any of the insurance policies described in this Agreement.
- b. That the aforesaid hold harmless agreement by Developer shall apply to all damages and claims for damages of every kind suffered, or alleged to have been suffered, by reason of any or the aforesaid operations referred to in this subsection, regardless of whether or not District has prepared, supplied water system installation, or regardless of whether or not such insurance policies shall have been determined to be applicable to any such damages or claims for damages.

This provision is not intended to create any cause of action in favor of any third party against Developer or the District or to enlarge in any way Developer's liability but is intended solely to provide for indemnification of the District from liability for damage or injuries to third persons or property arising from Developer's performance hereunder.

13.2. Neither Developer nor any of Developer's agents, contractors or subcontractors are, or shall be, considered to be agents of the District in connection with the performance of Developer's obligations under this Agreement.

# 14. REPAIR OR RECONSTRUCTION OF DEFECTIVE WORK

14.1. If, within a period of two years after final acceptance of the work performed under this Agreement, any structure or part of any structure furnished and/or installed or constructed, or caused to be installed or constructed by Developer, or any of the work done under this Agreement, fails to fulfill any of the requirement of this Agreement or the specifications referred to herein, Developer shall, without delay and without any cost to District, repair or replace or reconstruct

any defective or otherwise unsatisfactory part or parts of the work structure. Should Developer fail to act promptly or in accordance with this requirement, or should the exigencies of the situation as determined by the District in the exercise of its sole discretion require repair, replacement or reconstruction before Developer can be notified, District may, at its option, make the necessary repairs or replacements or perform the necessary work, and Developer shall pay to the District the actual cost of such repairs.

# 15. COSTS AND FEES

- 15.1. Developer shall be responsible for all fees and deposits as required by the District. All fees and deposits, shall be paid in full prior to the execution of this Agreement and before construction can take place.
- 15.2. Any additional costs and fees shall be paid in full prior to conveyance and acceptance of the water system.

# 16. CONVEYANCE AND ACCEPTANCE OF WATER SYSTEM

- 16.1. Upon completion of the water system in accordance with the approved water plans and submission of the required documentation, the Developer shall convey the water system to the District.
- 16.2. The Developer shall be responsible for insuring the pre-approved contractor furnish an irrevocable letter of credit to the District or a warranty bond (One Hundred (100%) of Developer's estimate) for a period of two years as stated in Sections 5.3 of this Agreement, asbuilt drawings with contractor redlines and AutoCAD files, materials list with quantities, labor, equipment, and materials, water system cost breakouts, compaction test report signed and sealed by a California Registered Engineer, notice of completion filed with San Bernardino County Recorder, fire flow tests of all hydrants, all required easements for water facilities and unconditional financial release from subcontractors and material providers, Upon compliance with all the terms and conditions of this Agreement, the District shall prepare the conveyance agreement accepting the water facilities and forward same to the address provided herein. Title to the ownership of said facilities and appurtenances shall thereby be conveyed to the District. The District shall thereafter operate and maintain said facilities so as to furnish water service to the development (Exhibit "A") in accordance with the District's ordinances, policies and Rules and Regulations.

# 17. PERMANENT WATER SERVICE

17.1. In no event shall permanent water services be provided to Developer's installed system until all applicable charges and fees have been paid by Developer and all facilities have been conveyed, free of all encumbrances, to the District, including any easements which may be required. Such conveyance shall occur in a timely manner in accordance with the terms of this Agreement.

# 18. BREACH OR DEFAULT OF AGREEMENT

- 18.1. If Developer refuses or fails to obtain prosecution of the work, or any severable part thereof, with such diligence as will insure its completion within the time specified, or any extension thereof, or fails to obtain completion of said work within such time, or if Developer should be adjudged as bankrupt, or Developer should make a general assignment for the benefit of Developer's creditors, or if a receiver should be appointed in the event of Developer's insolvency, or if Developer, or any of Developer's contractors, subcontractors, agents or employees, should violate any of the provisions of this Agreement, the District's General Manager or the General Manager's designee may serve written notice upon Developer and Developer's surety of breach of this Agreement, or of any portion therefore, and default of Developer.
- 18.2. In the event of any such notice, Developer's surety shall have the duty to take over and complete the work and the improvement herein specified; provided, however, that if the surety, within five (5) days after the serving upon of such notice of breach, does not give the District written notice of its intention to take over the performance of the contract, and does not commence performance thereof within five (5) days after notice to the District of such election, District may take over the work and prosecute the same to completion, by contract or by any other method District may deem advisable, for the account and at the expense of Developer, and Developer's surety shall be liable to the District for any excess cost or damages occasioned District thereby; and, in such event, District, without liability for so doing, may take possession of, and utilize in completing the work, such materials, appliances, plant and other property belonging to Developer as may be on the site of the work and necessary therefore.

# 19. SUCCESSORS BOUND

19.1. This Agreement shall be binding upon and inure to the benefit of each of the parties and their respective legal representatives, successors, heirs, and assigns.

# 20. ENFORCEMENT OF PROVISIONS

20.1. The District's failure to enforce any provisions of this Agreement or the waiver thereof in any instance shall not be construed as a general waiver or relinquishment on its part of any such provision, but the same shall nevertheless be and remain in full force and effect.

[SIGNATURES ON NEXT PAGE]

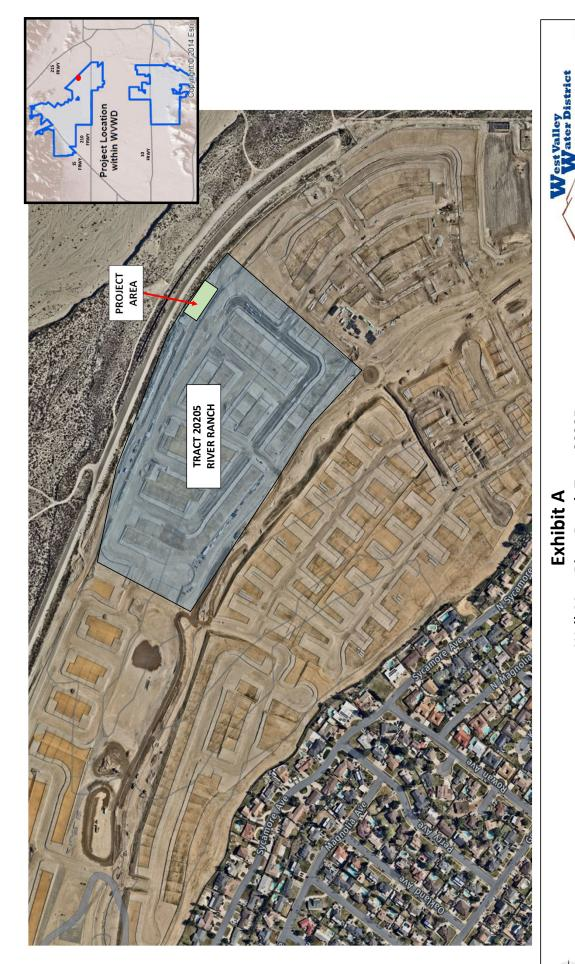
IN WI	TITNESS WHEREOF, the parties hereto execut	te this Agreement.
WEST	ST VALLEY WATER DISTRICT	
Ву:	Van Jew, Acting General Manager	Date:
a California	PER: omes of California, LLC ia limited liability company sor-in-interest by conversion to Lennar Hom	nes of California, Inc.)

By:

Authorized Agent

Date:\_\_\_

# Exhibit A





Well 4A at River Ranch Tract 20205

# Exhibit B



- GENERAL CONSTRUCTION NOTES
  ALL WORK SHALL BE PERFORMED IN ACCORDANCE WITH THESE PLANS AND
  PSECHOSTATIONS AND WINST VALLEW MIST BY STRONG STRON
- THE CONTRACTOR SHALL ARRANGE FOR A PRE-CONSTRUCTION COMPERENCE WITH THE RESTALLEY WATER TO THE THE ENGINEER AT LEAST ONE WEEK PRIOR TO PREAMBIAN CONSTRUCTION.
- - TOWARD SHAPE SHAPE SHAPE THE SHAPE SHAPE SO A EXCORNET TO SHAPE SH
- ANY CONTRACTOR PERFORMING WORK ON THIS PROJECT SHALL FAMILIARIZE HAKELE. WITH THE SITE AND SHALL BE SOLLET RESPONSIBLE FOR ANY DAMAGE TO ENSTING CHALLIES RESULVAN OBJECTIVE NO FROM HIS CENTRONS, WHETHER OF NOT SLCH FACILITIES AND SHOWN ON THESE PLANS.
  - THE CONTRACTOR SHALL INICOVER AND VERBY THE LOCATION AND DEPTH OF ALL BOSTING OUT THE LINES BROOKED THE CONTRACTOR SHALL INVITED. THE CONTRACTOR SHALL INJURIES. THE CONTRACTOR SHALL INJURIES. THE CONTRACTOR SHALL INJURIES. THE RESERVING ALL INJURIES. THE RESERVING ALL INJURIES. THE RESERVING ALL INJURIES. THE RESERVING SHALL INJURIES. THE RESERVING SHALL INJURIES. THE RESERVING ALL INJURIES. THE RESERVING SHALL INJURIES.
- PIPE TRENCH SHALL BE EXCHANTED TRUE TO UNE AND GROLGE IN ACCORDANCE WITH THE PLAN HOS SECRECATIONS. ALL BLOKET LEE, BLOCED TO AN ANNHEST SECRECATIONS TO PERSONARIES AND ACCORRANCE WITH THE STAKKONGS, ADDI-SECRECATIONS AND PERSONARIES AND PLACE MACKET LD TO THE STAKKONGS, ADDI-THE PIPE SHALL BE GONALULA MATERIAL WITH A MINIMUM SHAD ESLIVILATION FOR THE
  - NO PIPELINE SHALL BE INSTALLED ON FILL MATERIAL, WITHOUT FIRST MEETING IN-PLACE DEPISITY TESTS COMPACTION IN WITEMEDIATE ZONE SHALL BE COMPACTED TO 90%, RELATIVE COMPACTION.
    - COMPACTION TESTS SHALL BE REQUIRED FOR ALL TRENCH BACK FILL PER WEST VALLY WINTER DISTINCT STANDARDS AND SPECIFICATIONS ANDOR THE REQUIREMENTS OF MAY ARREN'T HANNES, JIRISDICTION.
- THE CONTRACTOR SHALL REPLACE IN KIND, TO THE SATISFACTION OF THE ENCINEER AND ANY AGENCY HAVING JURSDICTION THEREOF, ANY ROAD BASE PAVING, CURB AND GUTTER MIPROVEMENTS CUT, REMOVED OR DAMAGED IN CONJUNCTION WITH THE PROJECT.
  - PIPE DELIVERED TO THE SITE SHALL BE PROTECTED BY THE CONTRACTOR FROM DUST OR OTHER CONTRAINATION PROR TO PLACENG IN TRRICH AND SHALL BE INSTALLED IN ACCORDANCE WITH DISTRICT STANDARDS TO THE SATISFACTION OF THE DISTRICT'S WINSPECTOR.

VICINITY MAP

- ALL WORK SHALL BE INSPECTED BY THE WEST VALLEY WATER DISTRICT OR ITS DILY ALTHOUGHED AGENT. THE COMPRACTOR SHALL NO PROCEED WITH ARY SUBSECUENT PHASE OF WORK URIT. THE PREMOUS PHASE HAS BEEN INSPECTED AND APPROVED. THE CONTRACTOR, AT THE END OF EACH DAYS WORK, SWALL ENSURE THAT ALL OPENINGS NTO THE PIPELINE ARE SECURELY PLUGGED AND STOPPED SO THAT NO ANIMAL, FOWL OR ROCENT CAN ENTER THE PIPELINE.
- THE CONTRACTOR SHALL GIVE AT LEAST 2 WORKING DAYS WOTICE WHEN INSPECTIONS SPEECEMENT SECTIONS TO SECTIONS. THE STANDARD SPEECEMENTS BECOME INCESSARY AS SET FORTH IN THE STANDARD SPEECEMENTS.

# WATERLINE CONSTRUCTION NOTES

- ALL STATIONING SHOWN ON THESE PLANS IS MEASURED ALONG THE CENTER, INE OF THE TITRET OR AS SHOWN ON PLANS, MINIMUM PIPE COVER SHALL BE 42; NICHES OR AS SHOWN ON PLANS.
  - THE CONTRACTOR SHALL NOTEY THE DISTRICT AT LEAST 48 HOURS PRIOR TO THE COMMENCEMENT OF ANY TEENS TO EXSTING WITERLINES. SUCH TEENS AS MAY BE REQUIRED TO BE MADE SHALL MEET WITH THE APPROVAL OF THE DISTRICT.
- CONCRETE THRUST BLOCKS SHALL BE INSTALLED AT ALL PIPE BEINDS (WHERE PIPE CHANGES IN DIRECTION MORE THAN 10°1 AND FITTINGS, IN ACCORDANCE WITH DISTRICTS STANDARD DRAWING W.S.
- AN AIR RELEASE VALVE SHALL BE INSTALLED AT EVERY HIGH POINT IN THE SYSTEM. A BLOW-OFF ASSEMBLY SHALL BE INSTALLED AT EVERY LOW POINT IN THE SYSTEM. A VALVE BOX AND COVER SHALL BE INSTALLED AT EACH VALVE WHICH IS SET IN THE GROUND. THE CONTRACTOR SHALL BE RESPONSIBLE FOR SETTING VALVE BOXES TO GRADE AFTER FINAL GRADING OR PANING OFFERATION.
- ALL NEW WATER FACILITIES IMPROVEMENTS SHALL BE TESTED AND DISINFECTED PRIOR TO CONNECTIVE TO EXCESTING WHERE SYSTED, BY ARMY GAS, CONTRACTORS BHALL FURNISH AND INSTALL TRAPPOVARY BLACKBAS AS REQUIRED FOR PRESSURE TESTING. VALVES 12-INCHES AND LARGER SHALL BE BUTTERFLY VALVES. VALVES SHALL BE RATED FOR 100 P.3.L OR AS SHOWN ON THESE PLANS, OPERATION PRESSURE AND SHALL HAVE FLANGED ENGS.
  - THE CONTRACTOR SHALL NOTIFY THE FOLLOWING PRIOR TO STARTING ANY CONSTRUCTION WORK.

# NOTICE TO CONTRACTOR(S)

# MONUMENT PRESERVATION NOTE

SHEET 1 ......... TITLE SHEET
SHEET 2 ........ SITE PLAN AND DETAILS
SHEET 3 ........ PLAN AND PROFILE

INDEX TO SHEETS

WATERLINE IMPROVEMENT PLANS FOR WELL 4A IMPROVMENTS TRACT NUMBER 20205 LENNAR HOMES of CA, Inc.
980 MONTECITO DRIVE #302
CORONA, CALIFORNIA 92879
CONTACT: Ms. CAREY ADAMS
(951) 817-3552 D22027

3 OF 3 SHEETS

ZONE 4

Checked Job No.

Underground Service Alert
Call: TOLL FREE
1-800-227-2600

INTERPRETATION TO CONTRACT AND THE TOTAL TO THE CONTRACT AND THE CONTRACT

WEST VALLEY WATER DISTRICT

ES
NOT
ER
WA

WATER IMPROVEMENT PLANS

IN THE CITY OF RIALTO

 $\sim$  TRACT MAP No. 20205  $\sim$ 

WELL 4A IMPROVEMENTS

ROJECT LOCATION <

- PIPE 20" AND SMALLER SHALL BE CLASS 300 DUCTILE PIPE, WITH FULLY RESTRANED LUCHTS, PIPE 22" AND LANGER SHALL BE THICKNESS CLASS 150, 10 GA CEMENT MORTAN DATE AND CANTED STEEL PIPE OR AS \$876/PIED.
- WATER SERVICE LATERALS SHALL BE TYPE K COPPER LINE, MINMIUM I' DIAMETER, WITH 17 Y Y KNOLE VALVES WITH LOCK WING ON LOTS. THERE SHALL BE A SEPARATE SERVIC FOR EACH LOT BEING SERVICE. ONE SERVICE PER PIPE TRENCH, ALL SERVICE VALVES SYMUL BE CAPABLE OF 30 DEGREE THAN (LESS STOP).
  - ALL WATER SERVICE LATERALS SHALL BE INSTALLED AT THE SAME TIME AS MA SPLICE SHALL BE ALLOWED ON COPPER SERVICE LATERAL LINE.
- WATER SERVICE LATERALS SHALL BE TERMINATED 12" BEHIND CITY LIMITS TERMINATE 12" BEHIND FUTURE SIDEWALK.
- FIRE HYDRARTS SHALL BE 6"X 4"X 2-1/2" CLOW MODEL 850 OR EQUIAL, PANYTED WITH ON COAT PRIMISE AND ONE COAT YELLOW. THE 4"STEAMER OUTLET SHALL BE ONE ONE CHRO OR PITUNE CLIRB.
  - DEPTH OF COVER FOR WATER SERVICE LATERALS SHALL BE MINIMUM 30°, FOR WATER MANNS 10° AND SMALLER SHALL BE MINIMUM 30°, FOR 1°. TWO LURGER PIPE SHALL BE MINIMUM 30°, FOR 1°. TWO LURGER PIPE SHALL BE MINIMUM 30°, FOR 1°. TWO LURGER PIPE SHALL BE MINIMUM 30°, FOR 30°, FOR 10°, FOR 10°,

QUANTITIES 482 LF

- ALL WATER MAINS SHALL BE FLUSHED AND DISINFECT PRIOR TO USE AFTER INSTALLATION OR REPAIR.
- WATER SERVICE IS SUBJECT TO THE CURRENT DISTANY AMENDMENTS THERETO.

CONSTRUCTION TO BE IN ACCORDANCE WITH THE WE "STANDARDS FOR DOMESTIC WATER FACILITIES".

(3) FURNISH & INSTALL 36" PRECAST CATCH BASIN WITH PARKWAY GRATE, BROOKS PRODUCTS CB3636 OR ENGINEER APPROVED EQUAL

(4) FURNISH & INSTALL 12" HDPE DRAIN PIPE (ADS N12, OR ENGINEER APPROVED EQUAL)

(0) (0)

FURNISH & INSTALL 12", DUTILE IRON PIPE, CLASS 350, PER WEST VALLEY WATER DISTRICT SPECIFICATIONS

0

WATER CONSTRUCTION ITEMS

- IF CONSTRUCTION HAS NOT COMMENCED WITHIN TWO (2) YEARS OF THE DISTRICT APPROVAL.

  APPROVAL.
- CONTRACTOR TO FURNISH 2-YEAR WARRANTH INSTALLED WITH THIS PLAN.
- ALL DUCTLE IRON JOINTS, BENDS, AND FITTINGS SHALL BE MEC AS INDICATED ON THE PLANS.

DUCTILE IRON PIPE (DIP) NOTES
A. ALL DP SHALL BE INTERMALY RESTRAMED BE "NEST VALLEY WATER DISTRICT STANDARD W-30
B. ALL DP BENDS, FITTHNOS, AND JOHTS SHALL BE MECHANICALLY RESTRANDED AS INDICATED ON PLANS
C. ADDITIONAL, THENST BLOCKS MAY BE ADDED IN FILE DERI MERCHOSPORECTION

THE CHANTES SHOWN HEREON ARE PROVIDED ONLY FOR THE USE OF THE CHANTES

FROSPECTIVE INDUSES SHUT, MACE THEIR OWN DETERMINATION OF THE CHANTES

FROUNDED, AND SHULL MACE THEIR BID ON THEIR CONN ESTRATE.

FURNISH & INSTALL 12" OS&Y VALVE WITH STAINLESS STEEL STEM

INSPECTOR SHALL DETER NEEDED IN FIELD.

# HHIS CERTIFES THAT THESE PLANS AND SPECIFICATIONS HAVE BEEN DESIGNED UNDER MEDICAL SUPERVISION OF A CIVIL, ENGINEER LICENSED IN STATE OF CALIFORNIA AND VAE IN ACCORDANCIBUTH TITLE 22, CODE OF REGULATIONS, CHAPTER 16, CALIFORNIA NITREPROPERS STARAGHOUTH STATE OF CARIFORNIA.

RCE NO. 44120, EXP 06-30-23

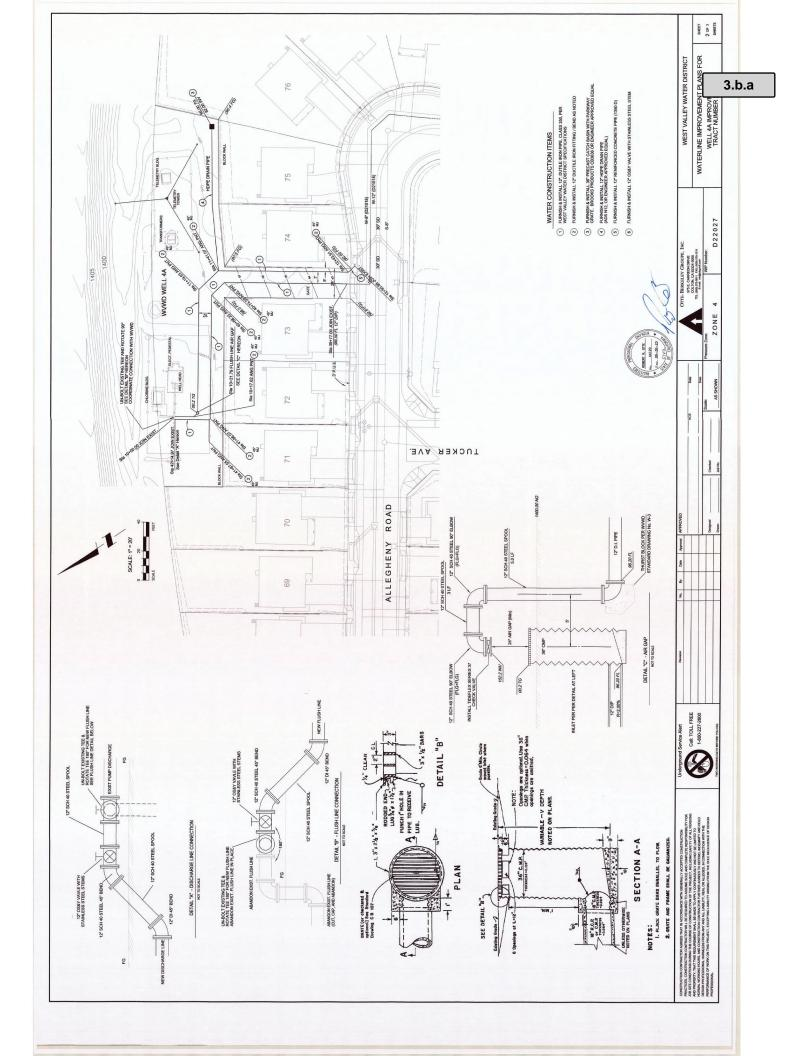
HIS CERTIFIES THAT THESE PLANS AND SPECIFICATIONS HAVE BEEN REVIENED BY AND KOCEPTED BY THE WESS VALLEY WATER BOSTRICT AND THAT THE DISTRICT IS WILLING AND ABLE TO SUPPLY/AFIER TO SERVE THIS LOCATION. WATER

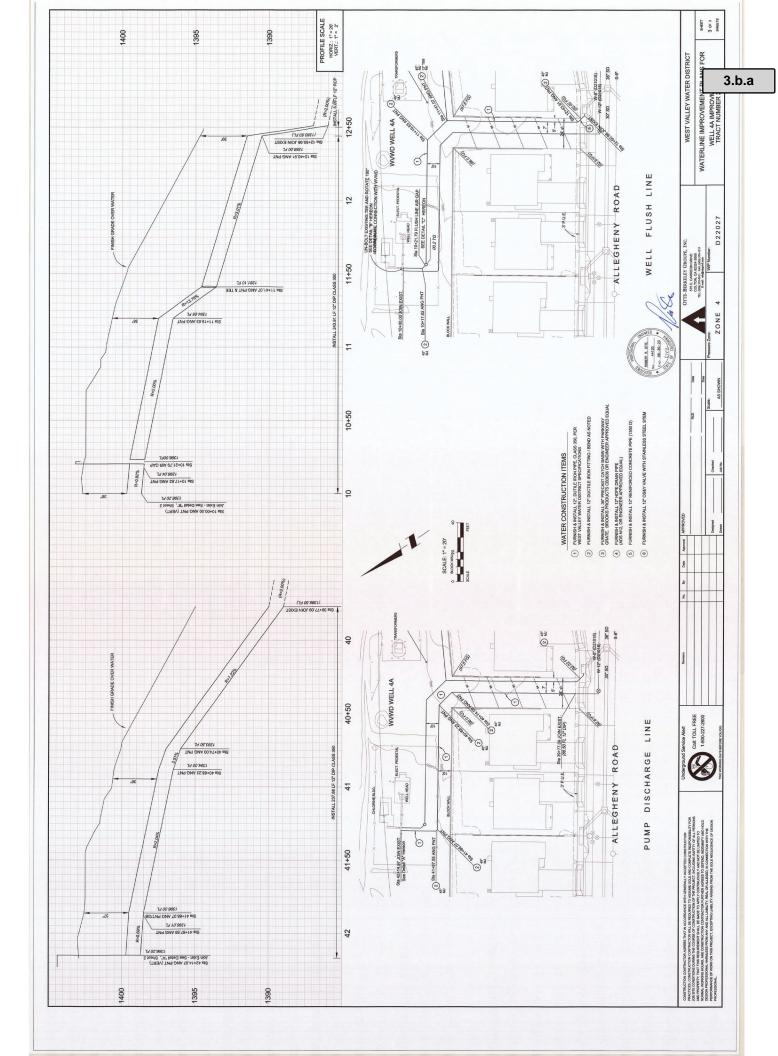
OWNER

ALTHE 64 6/15/ 22

SOILS ENGINEER
PETRA GEOSCIENCES, Inc.
40880-M COUNTY CENTER DRIVE
TEMECOLA, CALFRENA 52891
CONTACT: M. JML ARWOOD, CEG
(S1) 500-9271

3.b.a





# Exhibit C

(to be provided at later date)

# Exhibit D



# CALENDAR YEAR 2022 HOLIDAY SCHEDULE

HOLIDAY	DAY OBSERVED

New Year's Day Friday, December 31, 2021

Martin Luther King Jr. Day Monday, January 17, 2022

Presidents Day Monday, February 21, 2022

Memorial Day Monday, May 30, 2022

Independence Day Monday, July 4, 2022

Labor Day Monday, September 5, 2022

Veterans Day Friday, November 11, 2022

Thanksgiving Day Thursday, November 24, 2022

Day after Thanksgiving Friday, November 25, 2022

Day before Christmas Friday, December 23, 2022

Christmas Day Monday, December 26, 2022

New Year's Eve Friday, December 30, 2022



# BOARD OF DIRECTORS ENGINEERING, OPERATIONS AND PLANNING COMMITTEE STAFF REPORT

DATE: July 13, 2022

TO: Engineering, Operations and Planning Committee

FROM: Van Jew, Acting General Manager

SUBJECT: CONSIDER A WATER SYSTEM INFRASTRUCTURE INSTALLAION

AND CONVEYANCE AGREEMENT WITH LENNAR HOMES OF

CALIFORNIA, LLC FOR RIVER RANCH WELL 5A

# **BACKGROUND:**

Lennar Homes of California, LLC. ("Developer") is the owner of land located north of Sycamore Avenue, east of Country Club Drive and west of Oakdale Avenue in the City of Rialto, known as the River Ranch. The Developer has subdivided the land into multiple tracts to be developed into single family residential homes within River Ranch. The West Valley Water District ("District") owns and operates several well sites within the development which the Developer is responsible for reconnecting into the newly constructed well supply line which was built with River Ranch. District Well 5A is one of these well which must be reconnected into the well supply line in order to provide water to the Zone 4 service area.

# **DISCUSSION:**

The District and the Developer wish to enter into a Developer-Installed Water System Infrastructure Installation and Conveyance Agreement ("Agreement") in order to construct the water facilities needed to connect this well into the well supply line. This Agreement outlines the responsibilities of the Developer in constructing facilities, including insurance, indemnification and bonding requirements as well as conveyance and acceptance of the water system by the District. Attached as Exhibit A is a copy of the Water System Infrastructure Installation and Conveyance Agreement for this development.

# **FISCAL IMPACT:**

No fiscal impact to the District.

# **STAFF RECOMMENDATION:**

Staff recommends that the Committee forward a recommendation to the Board of Directors to authorize entering into a Water System Infrastructure Installation and Conveyance Agreement with Lennar Homes of California, LLC pertaining to River Ranch Well 5A.

Respectfully Submitted,



Van Jew, Acting General Manager

DG:ls

# **ATTACHMENT(S)**:

1. Exhibit A - Water System Infrastructure Installation Agreement

# **EXHIBIT A**

# WATER SYSTEM INFRASTRUCTURE INSTALLATION AND CONVEYANCE AGREEMENT

This water system infrastructure installation and conveyance agreement ("Agreement") is entered into and effective as of <u>July 21, 2022</u>, by and between LENNAR HOMES OF CALIFORNIA, LLC ("Developer"), and WEST VALLEY WATER DISTRICT ("District") who agree as follows:

The Developer is the owner of certain land described as **TRACT 20206** and as more fully (or further) shown on <u>Exhibit "A"</u>. In developing this land, the Developer is desirous of obtaining a public water supply adequate for domestic uses and public fire protection purposes and is desirous of integrating that water system into the District's public water system.

In order to provide facilities for a water supply to said land, it is the intention of the parties to this Agreement that the Developer shall furnish and install those water mains, fire hydrants, service laterals, water meters and valves, valve boxes, and all other appurtenant fittings and facilities required for a complete water system to serve the land shown on <u>Exhibit "A"</u>.

In order to implement the foregoing and in consideration of the terms and conditions herein contained, the parties further agree as follows:

# 1. DESIGN

- 1.1. Developer shall design and construct, at the Developer's own expense, the water facilities and appurtenances required to serve the development in accordance with final District-approved plans known as **WELL 5A IMPROVEMENTS TRACT NUMBER 20206**, as approved and provided at a later date attached herein as <u>Exhibit "B"</u> and in accordance with District-approved design standards and specifications, and the terms and conditions of this Agreement.
- 1.2. The water system design shall be by a Professional Engineer registered in the State of California, and in accordance with the District's most recent Rules and Regulations (the "Rules and Regulations"), the District's Standards for Domestic Water Facilities and Standard Drawings herein included by reference, all applicable District ordinances and policies and all City, County of San Bernardino, State of California, and Federal laws, ordinances, rules, regulations, codes and other legal requirements of all government bodies having jurisdiction over said construction and property (all of the foregoing requirements in this paragraph being collectively referred to herein at times as "Legal Requirements").
- 1.3. The District, at Developer's expense, shall review Developer's plans for the purpose of ensuring the adequacy of the design and conformance with the District's standards and specifications. The District reserves the right to add, delete, modify, change or amend any or all the plans and specifications.
- 1.4. In the event that the property to be developed includes multiple residential, condominiums, commercial or industrial uses, all site plans, grading plans, and any available plumbing plot plans shall be furnished to the District by Developer.

1.5. The District makes no warranties as to the correctness, accuracy or completeness of the plans and specifications. The accuracy, adequacy, suitability, and correctness of the water system design shall be the sole responsibility of the Developer.

# 2. CONSTRUCTION

- 2.1. Developer shall perform, or caused to be performed, all construction of the water system infrastructure installation pursuant to the approved water system plans, and all Legal Requirements.
- 2.2 The performance of this Agreement shall commence within ninety (90) calendar days from the date of this Agreement and shall be completed within one (1) year from the estimated construction start date.
- 2.3. Time is of the essence in this Agreement; provided that, in the event good cause is shown therefore, the general manager of the District ("General Manager") may extend the time for completion of the water system installation. Any such extension may be granted without the notice to Developer's surety, and extensions so granted shall not relieve the surety's liability on the bond to secure faithful performance of this Agreement. The General Manager shall be the sole and final judge as to whether or not good cause has been shown to entitle Developer to an extension.
- 2.4. The Developer and its contractor and subcontractors shall attend a preconstruction meeting with the District at the District's headquarters no less than five (5) working days prior to commencement of construction.
- 2.5. No work on water facilities shall commence prior to the completion of all required curbs and gutters.

# 3. LICENSES AND PERMITS

- 3.1. Developer, and all of Developer's contractors and subcontractors warrants it possesses, or shall obtain, and maintain during the term of this Agreement any and all licenses, permits, qualifications, insurance and approval of whatever nature that are legally required of Developer, its contractors, and all subcontractors to practice its profession, skill or business.
- 3.2. The work to be performed under this Agreement, except meter installations, shall be performed by Developer, or a contractor or subcontractor who is pre-approved by the District and is licensed under the laws of the State of California in the specialty Class of "C-34" Pipeline or Class "A" General Engineering. A copy of the contract between Developer and the selected pre-approved contractor and all subcontractors shall be submitted to the District for review and approval.
- 3.3. Excavation/resurfacing permits shall be secured by Developer at Developer's expense. Permits/easements to install, maintain and operate water system facilities in private property shall be secured by Developer at Developer's own expense prior to construction.

3.4. Developer shall, at Developer's own expense, be responsible for obtaining and adhering to a National Pollution Discharge Elimination System (NPDES) permit from the Regional Water Quality Board as required for construction or pipeline flushing and disinfection.

# 4. INSURANCE REQUIREMENTS

- 4.1. The following insurance requirements have been adopted by the District and shall be applicable to this Agreement. These requirements supersede the insurance requirements set forth in any other reference of the District, and to the extent of any conflict, the specified requirements herein shall prevail.
- 4.2. Developer shall ensure that Developer's contractors conform to the following insurance requirements and that all required documents are submitted to the District at the time of Agreement submittal: Developer shall ensure that its contractors and all subcontractors shall purchase and maintain insurance in amounts equal to the requirements set forth in (a) through (d) below, and shall not commence work under this Agreement until all insurance required under this heading is obtained in a form acceptable to the District, nor shall Developer allow any contractor or subcontractor to commence construction pursuant to a contract or subcontract until all insurance required of the contractor and any subcontractors has been obtained.
- a. <u>General Liability</u>: Developer shall ensure that its contractor and all subcontractors shall maintain during the life of this Agreement, a standard form of either Comprehensive General Liability insurance or Commercial General Liability insurance ("General Liability Insurance") providing the following minimum limits of liability: Combined single limit of \$1.0 million per occurrence for bodily injury, including death, personal injury, and property damage with \$2.0 million minimum aggregate, separate for this project as evidenced by endorsement. The insurance shall include coverage for each of the following hazards: Premises-Operations; Owners and Contractors Protective; Broad Form Property Damage contractual for Specific Contract; Severability of Interest or Cross-Liability; XCU Hazards; and Personal Injury With the "Employee" Exclusive Deleted.
- b. <u>Automotive/Vehicle Liability Insurance</u>: Developer shall ensure that its contractor and all subcontractors shall maintain a policy of automotive/vehicle liability insurance on a commercial auto liability form covering owned, non-owned and hired automobiles providing the following minimum limits of liability: Combined single limit of liability of \$1.0 million per accident for Bodily Injury, Death and Property Damage ("Automotive/Vehicle Liability Insurance").
- c. <u>Workers' Compensation Insurance</u>: Developer shall ensure that its contractor and all subcontractors shall provide such workers' compensation insurance with statutory minimum amounts of coverage, as required by the California *Labor Code* and other applicable law, and including employer's liability insurance with a minimum limit of \$1,000,000.00 ("Workers' Compensation Insurance"). Such Workers' Compensation Insurance shall be endorsed to provide for a waiver of subrogation against the District.
- d. <u>Excess Liability</u>: Developer shall ensure that its contractor and all subcontractors shall provide a policy providing excess coverage in a face amount necessary when

combined with the primary insurance, to equal the minimum requirements for General Liability Insurance and Automotive/Vehicle Liability Insurance.

- 4.3. The insurances provided for in Section 4.2 and its subsections above are subject to all of the following conditions:
- a. The insurance shall be issued and underwritten by insurance companies acceptable to the District, and shall be licensed by the State of California to do business on the lines of insurance specified. The insurers must also have an "A-" Policyholder's rating" and a "financial rating" of at least Class VII in accordance with the most current A.M. Best's Rating Guide.
- b. Developer's contractor and subcontractors may satisfy the limit requirements in a single policy or multiple policies. Any such additional policies written as excess insurance shall not provide any less coverage than that provided by the first or primary policy.
- c. Any costs associated with a self-insured program, deductibles, or premium rating programs that determine premium based on loss experience shall be for the account of Developer, Developer's contractor and subcontractors, and the District shall not be required to participate in any such loss. If any such programs exist, Developer, Developer's contractor and subcontractors, agree to protect and defend the District in the same manner as if such cost provisions were not applicable.
- d. Developer shall ensure that its contractor and all subcontractors shall have presented at the time of execution of the Agreement, the original policies of insurance and a certificate of insurance naming the District as the certificate holder and that such coverage is in force and complies with the terms and conditions outlined herein.
- e. If an insurance policy contains a general policy aggregate of less than the minimum limits specified, then the policy coverage shall be written with limits applicable solely to this Agreement, as specified, and shall not be reduced by or impaired by any other claims arising against Developer. These policy limits shall be set forth by separate endorsement to the policy.
- 4.4. Each such policy of General Liability Insurance and Automotive/Vehicle Liability Insurance shall contain endorsements providing the following:
- a. The District, their board members, officers, agents, employees, consultants, and engineers, are hereby declared to be additional insureds under the terms of this policy, but only with respect to the operations of the Developer at or upon any of the premises of the District in connection with the Agreement with the District, or acts or omissions of the additional insureds in connection with, but limited to its general supervision or inspection of said operations and save for any claims arising from the sole negligence or sole willful misconduct the District.
- b. No policy shall be canceled, limited, materially altered, or non-renewed by the insurer until thirty (30) days after receipt by the District of a written notice of such cancellation or reduction in coverage.
- c. This insurance policy is primary insurance and no insurance held or owned by the designated additional insureds shall be called upon to cover a loss under this policy.

# 5. BONDING REQUIREMENTS

- 5.1. Developer shall provide a Contractor's proposal based on the District approved water system plans. The Developer will provide a Contractor's proposal and will be submitted to the District for review and approval at a later date (Exhibit "C"), and shall be used as the basis for bonding requirements for the water system described in the plans provided to the District by the Developer and approved for construction by the District.
- 5.2. Performance Bond: The Contractor's proposal from the Developer for WELL 5A IMPROVEMENTS TRACT NUMBER 20206, is TBD –DEVELOPER WILL PROVIDE BOND AMOUNT AT A LATER DATE DOLLARS and 00/100 (\$0.00). Developer shall and by this Agreement does guarantee the Developer's faithful performance of this Agreement and all of its terms and conditions. The Developer shall provide the District with a performance bond from a surety institution licensed by the State of California and authorized to do and doing business in said State, valid and renewable until such improvements are accepted by the District. The performance bond shall be in the amount of DEVELOPER WILL PROVIDE BOND AMOUNT AT A LATER DATE TBD DOLLARS and 00/100 (\$0.00) equal to 100 percent of the approved Developer's estimate.
- 5.3. Warranty Bond: The Developer's pre-approved contractor shall furnish a two-year warranty bond for all work completed in accordance with the approved plans. The approved plans will be provided at a later date (Exhibit "B"). Before District's acceptance of the completed water facilities and appurtenances, such facilities and appurtenances shall be free from any and all liens and encumbrances and free from any and all defects in the materials or construction thereof. The two-year warranty shall be a warranty bond beginning on the date of acceptance of the water facilities by the District.

# 6. MATERIALS

6.1. The water system facilities to be installed pursuant to this Agreement shall become an extension of the distribution system of the District. All materials used must conform to District specifications for such materials pursuant to all applicable Legal Requirements.

### 7. NOTICES

- 7.1. All notices herein required shall be in writing, and delivered in person or sent by registered mail, postage prepaid.
  - 7.2. Notices required shall be given to the **District** addressed as follows:

WEST VALLEY WATER DISTRICT

Attn: General Manager Post Office Box 920 Rialto, CA 92377

RE: WELL 5A IMPROVEMENTS TRACT NUMBER 20206

7.3. Notices required shall be given to **Developer** addressed as follows:

LENNAR HOMES OF CALIFORNIA, LLC ATTENTION: RYAN COMBE 980 MONTECITO, SUITE 302 CORONA, CA

RE: WELL 5A IMPROVEMENTS TRACT NUMBER 20206

7.4. Notices required shall be given to **Surety** addressed as follows:

SURETY NAME:

**ADDRESS** 

RE: WELL 5A IMPROVEMENTS TRACT NUMBER 20206

- 7.5. Provided that any party or Surety may change such address by notice in writing to the other party, and thereafter, notices shall be addressed and transmitted to the new address.
- 7.6. The Developer or its contractor shall provide the District forty-eight (48) hours advance notice of request for inspection or testing.
  - 7.7. The District is closed on the holidays listed in Exhibit "D".

# 8. NOTICE TO PROCEED TO CONSTRUCT WATER SYSTEM FACILITIES

8.1. Upon acceptance of the insurance and aforementioned bonds in the amounts provided herein and approval by the District and upon payment of all applicable charges, the Agreement shall be signed by Developer and the District. The District shall return an original copy of the signed Agreement with a letter to Developer giving notice to proceed to construct the water system facilities.

# 9. INSPECTION

- 9.1. It is understood that the sole purpose and intent of the District's inspection and testing is to validate that the materials, workmanship, and construction of the water facilities are in compliance with the District-approved final plans, the District's Rules and Regulations, the Standards for Domestic Water Facilities, the Standard Drawings, and all other applicable District requirements. Developer acknowledges and represents that it assumes full and sole responsibility for the safety and management of the project.
- 9.2. Developer shall at all times maintain proper facilities and provide safe access for inspection by the District to all parts of the work and to the shops wherein the work is in preparation. Additionally, in connection with the performance of this Agreement, the District shall have the authority to enter the work site at any time for the purpose of identifying the existence of conditions, either actual or threatened, that may present a danger of hazard to any and all employees. Developer agrees that the District, in its sole authority and discretion, may order the immediate abatement of any and all conditions that may present an actual or threatened danger or hazard to any and all employees at the work site. Furthermore, Developer acknowledges the provisions of California *Labor Code* Section 6400 et seq., which requires that employers shall

furnish employment and a place of employment that is safe and healthful for all employees working therein. In the event the District identifies the existence of any condition that presents an actual or threatened danger or hazard to any or all employees at the work site, the District is hereby authorized to order an immediate abatement of that condition.

- 9.3. All work and materials shall be subject to inspection, testing, and acceptance by the District at Developer's expense. In the event Developer arranges to have materials fabricated for the project, Developer may be required to arrange for the District to inspect that material during fabrication at Developer's expense.
- 9.4. All material fabrications shall be preapproved by the District and must conform to District standards and specifications.
- 9.5. The District's inspectors shall have full, unlimited access to perform continuous inspection and have the authority to stop work at any time, by written notice, without any liability whatsoever to the District, if, in the inspectors' judgment, the work called for by this Agreement, or the District approved plans, or the specifications is not being installed or performed in a satisfactory and workmanlike manner according to District's standards and specifications and/or in the event the materials do not comply with the District's standards and specifications.
- 9.6. Final acceptance of all material to be purchased or fabricated by Developer under this Agreement shall be made only with the prior approval of the District. Approval by the District, however, shall not operate to relieve the material supplier or Developer of any guarantees, warranties, or the duty of compliance with any of the requirements of the approved plans and specifications or of this Agreement. All construction pursuant to this Agreement shall be inspected pursuant for conformity with District requirements. Developer shall pay actual costs for inspections.

# 10. TESTING AND DISINFECTION

10.1. All water system facilities and components constructed pursuant to this Agreement shall adhere to all requirements for testing, disinfection, and flushing pursuant to District standards and Legal Requirements.

# 11. RELOCATIONS, RECONSTRUCTIONS, AND DAMAGES

11.1. Developer accepts the responsibility for and the costs occasioned by any reconstruction, relocation, damages to, or changes of water services or facilities caused or contributed to directly or indirectly by any subsequent changes in the location of any of said facilities or water meters or water services.

# 12. AS-CONSTRUCTED DOCUMENTATION

12.1. In order for the District to accept the facilities, Developer shall provide all required documentation as specified in the Standards for Domestic Water Facilities, including As-Built drawings.

# 13. INDEMNIFICATION

- 13.1. Developer hereby agrees to and shall protect, defend, indemnify and hold the District and its board members, officers, agents, employees, and engineers free and harmless from any and all liability losses, damages, claims, liens, demands and cause of action of every kind and character including, but not limited to, the amounts of judgments, penalties, interests, court costs, attorney's/legal fees, and all other expenses incurred by the District arising in favor of any party, including claims, liens, debts, demands for lost wages or compensation, personal injuries, including employees or the District, death or damages to property (including property of the District) and without limitation by enumeration, all other claims or demands of every character occurring or in any way incident to, in connection with or arising directly or indirectly out of the obligations herein undertaken or out of the operations conducted by Developer save and except claims or litigation arising through the sole negligence or sole willful misconduct of the District or the District's agents and employees. Developer shall investigate, handle, respond to, provide defense for and defend any such claims, demand, or suit at the sole expense of Developer even if the claim or claims alleged are groundless, false or fraudulent. Developer agrees to, and shall defend the District and its members, directors, officers, agents, employees, and engineers from any suits or actions at law or in equity for damages caused, or alleged to have been caused, by reason of any of the aforesaid operations, provided as follows:
- a. That the District does not and shall not waive any rights against Developer which it may have by reason of the aforesaid hold harmless agreement, because of the acceptance by the District, or the deposit with District by Developer, or any of the insurance policies described in this Agreement.
- b. That the aforesaid hold harmless agreement by Developer shall apply to all damages and claims for damages of every kind suffered, or alleged to have been suffered, by reason of any or the aforesaid operations referred to in this subsection, regardless of whether or not District has prepared, supplied water system installation, or regardless of whether or not such insurance policies shall have been determined to be applicable to any such damages or claims for damages.

This provision is not intended to create any cause of action in favor of any third party against Developer or the District or to enlarge in any way Developer's liability but is intended solely to provide for indemnification of the District from liability for damage or injuries to third persons or property arising from Developer's performance hereunder.

13.2. Neither Developer nor any of Developer's agents, contractors or subcontractors are, or shall be, considered to be agents of the District in connection with the performance of Developer's obligations under this Agreement.

# 14. REPAIR OR RECONSTRUCTION OF DEFECTIVE WORK

14.1. If, within a period of two years after final acceptance of the work performed under this Agreement, any structure or part of any structure furnished and/or installed or constructed, or caused to be installed or constructed by Developer, or any of the work done under this Agreement, fails to fulfill any of the requirement of this Agreement or the specifications referred to herein, Developer shall, without delay and without any cost to District, repair or replace or reconstruct

any defective or otherwise unsatisfactory part or parts of the work structure. Should Developer fail to act promptly or in accordance with this requirement, or should the exigencies of the situation as determined by the District in the exercise of its sole discretion require repair, replacement or reconstruction before Developer can be notified, District may, at its option, make the necessary repairs or replacements or perform the necessary work, and Developer shall pay to the District the actual cost of such repairs.

#### 15. COSTS AND FEES

- 15.1. Developer shall be responsible for all fees and deposits as required by the District. All fees and deposits, shall be paid in full prior to the execution of this Agreement and before construction can take place.
- 15.2. Any additional costs and fees shall be paid in full prior to conveyance and acceptance of the water system.

#### 16. CONVEYANCE AND ACCEPTANCE OF WATER SYSTEM

- 16.1. Upon completion of the water system in accordance with the approved water plans and submission of the required documentation, the Developer shall convey the water system to the District.
- 16.2. The Developer shall be responsible for insuring the pre-approved contractor furnish an irrevocable letter of credit to the District or a warranty bond (One Hundred (100%) of Developer's estimate) for a period of two years as stated in Sections 5.3 of this Agreement, asbuilt drawings with contractor redlines and AutoCAD files, materials list with quantities, labor, equipment, and materials, water system cost breakouts, compaction test report signed and sealed by a California Registered Engineer, notice of completion filed with San Bernardino County Recorder, fire flow tests of all hydrants, all required easements for water facilities and unconditional financial release from subcontractors and material providers, Upon compliance with all the terms and conditions of this Agreement, the District shall prepare the conveyance agreement accepting the water facilities and forward same to the address provided herein. Title to the ownership of said facilities and appurtenances shall thereby be conveyed to the District. The District shall thereafter operate and maintain said facilities so as to furnish water service to the development (Exhibit "A") in accordance with the District's ordinances, policies and Rules and Regulations.

#### 17. PERMANENT WATER SERVICE

17.1. In no event shall permanent water services be provided to Developer's installed system until all applicable charges and fees have been paid by Developer and all facilities have been conveyed, free of all encumbrances, to the District, including any easements which may be required. Such conveyance shall occur in a timely manner in accordance with the terms of this Agreement.

#### 18. BREACH OR DEFAULT OF AGREEMENT

- 18.1. If Developer refuses or fails to obtain prosecution of the work, or any severable part thereof, with such diligence as will insure its completion within the time specified, or any extension thereof, or fails to obtain completion of said work within such time, or if Developer should be adjudged as bankrupt, or Developer should make a general assignment for the benefit of Developer's creditors, or if a receiver should be appointed in the event of Developer's insolvency, or if Developer, or any of Developer's contractors, subcontractors, agents or employees, should violate any of the provisions of this Agreement, the District's General Manager or the General Manager's designee may serve written notice upon Developer and Developer's surety of breach of this Agreement, or of any portion therefore, and default of Developer.
- 18.2. In the event of any such notice, Developer's surety shall have the duty to take over and complete the work and the improvement herein specified; provided, however, that if the surety, within five (5) days after the serving upon of such notice of breach, does not give the District written notice of its intention to take over the performance of the contract, and does not commence performance thereof within five (5) days after notice to the District of such election, District may take over the work and prosecute the same to completion, by contract or by any other method District may deem advisable, for the account and at the expense of Developer, and Developer's surety shall be liable to the District for any excess cost or damages occasioned District thereby; and, in such event, District, without liability for so doing, may take possession of, and utilize in completing the work, such materials, appliances, plant and other property belonging to Developer as may be on the site of the work and necessary therefore.

#### 19. SUCCESSORS BOUND

19.1. This Agreement shall be binding upon and inure to the benefit of each of the parties and their respective legal representatives, successors, heirs, and assigns.

#### 20. ENFORCEMENT OF PROVISIONS

20.1. The District's failure to enforce any provisions of this Agreement or the waiver thereof in any instance shall not be construed as a general waiver or relinquishment on its part of any such provision, but the same shall nevertheless be and remain in full force and effect.

[SIGNATURES ON NEXT PAGE]

IN WI	TNESS WHEREOF, the parties hereto exe	cute this Agreement.
WEST	T VALLEY WATER DISTRICT	
Ву:	Van Jew, Acting General Manager	Date:
a California	PER: mes of California, LLC a limited liability company or-in-interest by conversion to Lennar Ho	omes of California, Inc.)

By:

Authorized Agent

Date:\_\_\_

# Exhibit A





Well 5A at River Ranch Tract 20206

# Exhibit B

# GENERAL CONSTRUCTION NOTES

- ALL WORK SHALL BE PERFORMED IN ACCORDANCE WITH THESE PLANS AND SPECIFICATIONS AND WEST VALLEY WATER DISTRICT'S STANDARDS FOR DOMESTIC WATER FACILITIES AS OF THE DATE OF PLAN APPROVAL.
- THE CONTRACTOR SHALL ARRANGE FOR A PRE-CONSTRUCTION CONFERENCE WITH WAST VALLEY WATER DISTINCT AND THE ENGINEER AT LEAST ONE WEEK PRIOR TO BEGINNING COSTRUCTION.
- THE CONTRACTORS ATTENTION IS EXPRESSLY DIRECTED TO ALL THE REQUIREMENTS AND PROVISIONS OF THE STIFF OF CALLIPONNIA ASETTY REGULATIONS, CONFEDENT HERETO SHALL BE STREATH ESPRONEDD DURING THE BITTEL LIFE OF THE CONTRACT. CALL-SHAN EXCAVATION PERMIT SHALL BE REQUIRED FOR TRENCHES IN EXCESS OF 5.0 FEET IN DEPTH.
- CONTRACTOR, ADDRESS THAT RESEARCH AS COMETTER REQUESTED TO AN ADDRESS TO AN ADDRESS THE AD
- ANY CONTRACTOR PERFORMING WORK ON THIS PROJECT SHALL PAMILLARIZE HINISEL THE THE STEEP ON SHALL BE SOURCH YESPONSBILE FOR ANY DAMAGE TO EXSTING FACILITIES RESULTING DIRECTLY OR NOTHECTLY PROM HIS OPERATIONS, WHETHER OI NOT SUCH FACILITIES ARE SHOWN ON THESE PLANS.
- THE CONTRACTOR SHALL UNCOVER AND VERIET THE LOCATION AND DEPTH OF ALL BESINNEN ULTHER SPROY TO EXCANATION. THE CONTRACTORS SHALL MAKE APPROPRIATE ARRANGEMENTS FOR THE PROTECTION OF ALL ULTHITES. THE CONTRACTORS SHALL NOTIFY UNDERGROUND SERVICE ALERT AT 1-800-2272-2800 PRICE ALERT MAY 1-800-2272-2800 PRICE ALEXT MAY.
  - THE CONTRACTOR SHALL DISPOSE OF ALL SURPLUS EXCAVATION OUTSIDE OF THE PROJECT AREA.
- PRE TRENCH SHALL BE EXCHANTED TRUE TO LINE AND GRADE IN ACCORDANCE WITH THE NATION SECRETARITIES. ALL BIOKET LESS ALLE ENACED IN ANNANES. STATEMENT OF ENGINEERS AND NACOGRANGE WITH THE STANDANGS. ADDRESS AND SECRETARIES AND SECRETARIES AND SECRETARIES. THE STANDANGS AND SECRETARIES AND SECRETARIES AND SECRETARIES (E.S. DISCOMPLESS AND SECRETARIES (E.S. DISCOMPLESS AND SECRETARIES (E.S. DISCOMPLESS OF SECRETARIES (E.S. DISCOMPLESS OF SECRETARIES (E.S. DISCOMPLESS OF SECRETARIES (E.S. DISCOMPLESS OF SECRETARIES OF SECRETARIES (E.S. DISCOMPLESS OF SECRETARIES OF SECRETAR

W EASTON STREET

- NO PIPELINE SHALL BE INSTALED ON FILL MATERIAL WITHOUT FIRST MEETING IN-PLACE BENSITY TESTS, COMPACTION IN INTERNEDIATE ZONE SHALL BE COMPACTED TO 90% THE TABLE COMPACTION.
- THE CONTRACTOR SHALL REPLACE IN KIND, TO THE SATISFACTION OF THE AND ANY ASSENCY MANNG, JURISDICTION THEREOF, MAY ROAD BASE, PANING, CURB, AND GUTTER OR OTHER IMPROVEMENTS CUT, REMOVED OR DAMAGED IN CONJUNCTION WITH THIS PROJECT. COMPACTION TESTS SHALL BE REQUIRED FOR ALL TRENCH BACK FILL PER WEST VALLEY WATER DISTRICT STANDARDS AND SPECIFICATIONS ANDIOR THE REQUIREME OF ANY AGENCY HAVING JURISDICTION.

W BASE LINE ROAD

- PIPE DELIVERED TO THE SITE SHALL BE PROTECTED BY THE CONTRACTOR FROM, DUST OR OTHER CONTRAINATION PRIOR TO PLACING IN TRENCH AND SHALL BE. INSTALLED IN ACCORDANCE WITH DISTRICT STANDARDS TO THE SATISFACTION OF THE DISTRICT'S MINSPECTOR.
- 4. ALL WORK SHALL BE NISPECTED BY THE WEST VALLEY WATER DISTRICT OR ITS DILLY MATHORIZED ROBERT. THE CONTRACTOR SHALL FOR PROCEDED WITH ARY SUBSECUEN PHASE OF WORK UNTL. HE PREJOCUS PHASE HAS BEEN INSPECTED AND APPROVED. INSPECTION SHALL BE MADE OF THE FOLLOWING PHASES OF WORK. THE CONTRACTOR, AT THE END OF EACH DAYS WORK, SHALL ENSURE THAT ALL OPENINGS INTO THE PIETURE ARE SECURELY PLUGGED AND STOPPED SO THAT NO AMEN, FOWL OR ROOBET CAN ENTER THE PPELINE.
- THE CONTRACTOR SHALL GIVE AT LEAST 2 WORKING DAYS NOTICE WHEN INSPECTIONS ONE BEIGHEERING JUDGMENTS BECOME NECESSARY AS SET FORTH IN THE STANDARD SPECIELZTONS.

# NOTICE TO CONTRACTOR(S)

ALL STATIONING SHOWN ON THESE PLANS IS MEASURED ALONG THE CENTERLINE OF THE STREET OR AS SHOWN ON PLANS. MINIMUM PIPE COVER SHALL BE 42-INCHES OR AS SHOWN ON PLANS.

WATERLINE CONSTRUCTION NOTES

THE ENSTREES AND LOCKING WAY UNDERSOLDED INTO PRESCOUNTS ON STREET OF STREET

FOR JUST OF AGREES THAT HE SHALL ASS JURE BOLE AND COUNTE FRESHONSBILLTY FOR JUST SITE OF AGREES AND CHARGE AND CHARGING THAT OF A PROJUMENT STATE OF AGREES AND CHARGING SEATT OF A RESPONSE AND CHARGING SEATT OF A RESPONSE AND CHARGING SEAT OF A RESPONSE A RESPONSE OF A RESPONSE SEAT OF A RESPONSE AND CHARGING SEAT OF A RESPONSE SEA

CONCRETE THRUST BLOCKS SHALL BE INSTALLED AT ALL PIPE BENDS (WHERE PIPE GLANNES IN DIBECTION MORE THAN 10") AND FITTINGS, IN ACCORDANCE WITH DISTRICTS STANDAND DRAWING W.S.

AN AIR RELEASE VALVE SHALL BE INSTALLED AT EVERY HIGH POINT IN THE SYSTEM. A BLOW-OFF ASSEMBLY SHALL BE INSTALLED AT EVERY LOW POINT IN THE SYSTEM.

A VALVE BOX AND COVER SHALL BE INSTALLED AT EACH VALVE WHICH IS SET IN THE GROUND. THE CONTRACTORS SHALL BE RESPONSIBLE FOR SETTING VALVE BOXES TO GRADBE AFTER FIRM, GRADING OR PAYING OPERATION.

ALL 30" WATER MAINS SHALL BE CEMENT MORTAR LINED AND COATED STEEL PIPE (10 GA MINIMUM) CLASS 150.

THE CONTRACTOR SHALL NOTBY THE DISTRICT AT LEAST 48 HOURS PRIOR TO THE COMMENCEMENT OF ANY TENS TO DESTRICE WITERINES. SHOTH THEN ANY DE COMMENCEMENT OF ANY ALL WEET WITH THE APPROVAL OF THE DISTRICT.

# MONUMENT PRESERVATION NOTE

VALVES 12-INCHES AND LARGER SHALL BE BUTTERFLY VALVES, VALVES SHALL BE RATED RATED PS. LOCK AS SHOWN ON THESE PLANS, OPERATION PRESSURE AND SHALL HAVE FLANIGED BEID.

8. ALL HEW WATER PACILITIES IMPROVEMENTS SHALL BE TESTED AND DISINFECTED PRIOR CONNECTING TO DESTING WATER SYSTEM, PER ANNIVAL OSS. CONTRECTOR SHALL FLORINED FOR PRESSURE TESTING. FLORINED FOR PRESSURE TESTING.

THE CONTRACTOR SHALL NOTIFY THE FOLLOWING UTILITY COMPANIES AND AGENCIES PRIOR TO STARTING ANY CONSTRUCTION WORK.

# IN THE CITY OF RIALTO

# WATER IMPROVEMENT PLANS $\sim$ TRACT MAP No. 20206 $\sim$

WELL 5A IMPROVEMENTS

PROJECT LOCATION <

A STATE OF THE STA	WATER CONSTRUCTION
3nva	(1) FURNISH & INSTALL 12", DUTILE II WEST VALLEY WATER DISTRICT 8
	(2) FURNISH & INSTALL 12" DUCTILE
FOOTHILL FWY	(3) FURNISH & INSTALL 12" REINFOR
STON STREET  E EASTON  ILE	(4) FURNISH & INSTALL 24" SCHEDUL WEST VALLEY WATER DISTRICT 8
va adisas	WIT THE CLANTITIES SHOWN HEREON  WITH RECLIFICATION OF SHALL AND THE PROPERTY OF SHALL AND THE P
LINE ROAD Z E BASELINE ROAD	DUCTILE IRON A. ALL DIP SHALL BE INTERNALLY RES
	B. ALL DIP BENDS, FITTINGS, AND JOIN C. ADDITIONAL THRUST BLOCKS MAY F
VICINITY MAP	
NOT TO SCALE	

# QUANTITIES 144 LF IRON PIPE, CLASS 350, PER SPECIFICATIONS

IRON FITTING / BEND AS NOTED. RCED CONCRETE PIPE (1350 D)

13 LF

- LE 40 STEEL CONDUCTOR TUBE, PER STANDARD DWG W-23

# N ARE PROVIDED ONLY FOR THE USE OF THE CHANTIES WAS THEIR OWN DETERMINATION OF THE QUANTITIES IR HID ON THEIR OWN ESTIMATE

N PIPE (DIP) NOTES STRANDE BE WEST VILLEY WATER DISTRICT STANDARD W-30 MTS SHALL BE MECHANICALLY RESTRANED AS INDICATED ON PLANS BE ADDED IN FIBLD PER NOFECTORS DIRECTION

- PIPE 20" AND SMALLER SHALL BE CLASS 350 DUCTILE PIPE, WITH FULLY RESTRANED COUNTS, PIPE 24" AND LANGERS SHALL BE THICKNESS CLASS 150, 10 GA CEMENT MORT AND LANGED AND COATED STEEL PIPE OR AS SPECIFIED.
- WATER SERVICE LATERALS SHALL BE TYPE K COPPER LINE, MINIMUM I' DIAMETER, WITH 
  YET YARGE WATEN SWITH LOCK WINNO ON LOTS. THERE SHALL BE A SEPARATE SERVICE FOR EACH LOT BEING SERVICE. ONE SERVICE PER PIPE TRENCH ALL SERVICE VALVES 
  SHALL BE CAPABLE OF 380 DECREE TURN (LESS STOP).
- ALL WATER SERVICE LATERALS SHALL BE INSTALLED AT THE SAME SPLICE SHALL BE ALLOWED ON COPPER SERVICE LATERAL LINE.

WATER SERVICE LATERALS SHALL BE TERMINATED 12" BEHIND REAF CITY LIMITS TERMINATE 12" BEHIND FUTURE SIDEWALK.

- FIRE HYDRANTS SHALL BE 6" X 4" X 2-1/2" CLOW MODEL 850 OR EQUAL, PAINTED WITH ONE COAT PRIMERS AND ONE COAT YELLOW. THE 4" STEAMER OUTLET SHALL BE PERPENDICULARY TO THE CLIRED OR FUTURE CLIRE.
- DEPTH OF COVER FOR WATER SERVICE LATERALS SHALL BE MINIMUM 30°; FOR WATER MAMS 10° AND SMALLER SHALL BE MINIMUM 30°; FOR TA AND LABERS PIPE SHALL BE MINIMUM 30°; FOR THE OFFICE PROPERTY SHOWN FINISH GRADE.
- ALL WATER MAINS SHALL BE FLUSHED AND DISINFECTED PER AWW/PRIOR TO USE AFTER INSTALLATION OR REPAIR.
- CONSTRUCTION TO BE IN ACCORDANCE WITH THE WEST STANDARDS FOR DOMESTIC WATER FACILITIES".
- WATER SERVICE IS SUBJECT TO THE CURREN ANY AMENDMENTS THERETO.
- IF CONSTRUCTION HAS NOT COMMENCED WITHIN TWO (2) YEARS OF THE DISTRICT APPROVAL. DATE, THIS PLAN SHALL BE RESUBMITTED TO THE DISTRICT FOR REVIEW AND APPROVAL.
- WATER LINES TO BE INSTALLED ONLY AFTER GUTTER.
- ALL DUCTILE IRON JOINTS, BENDS, AND AS INDICATED ON THE PLANS. INSPECTOR SHALL DETERM NEEDED IN FIELD.

# DESIGN

I, CERTIFIES THAT THESE PLANS AND SPECIFICATIONS HAVE BEEN DESIGNED LINDER BLOCK SUFFERING SUFFICIENT SPECIFICAL AND THE STATE OF CALIFORNIA AND IN ACCORDANGE WITH THE 22, CODE OF REGULATIONS, CHAPTER 16, CALIFORNIA ERWORKS STÂNDAGD OF THE STATE OF CALIFORNIA.

SIGNATURE OF DESIGN ET

IFIES THAT THESE PLAKS AND SPECIFICATIONS HAVE BEEN REVIEWED BY AND BY THE WEST VALLEY WATER DISTRICT AND THAT THE DISTRICT IS WILLING OSUPE, VIWATER TO SERVE THIS LOCATION.

Harry En Gree 22

INDEX TO SHEETS

SHEET 1 ........ TITLE SHEET
SHEET 2 ....... SITE PLAN AND DETAILS
SHEET 3 ....... PLAN AND PROFILE



OWNER

LENNAR HOMES of CA, Inc. 980 MONTECITO DRIVE #302 CORONA, CALIFORMA 92879 CONTACT: M. GREG MENDOZA (951) 817-3515

PETRA GEOSCIENCES, Inc. 40890-M COUNTY CENTER DRIVE TEMECULA, CALLFORNIA 92891 CONTACT: Mr. JIM LARWOOD, CEG (95) 900-9271 SOILS ENGINEER

CONTRICTOR CONTRICTOR ATT IN A CONCRETE OF TREATMENT OF CONTRICTOR OT CONTRICTOR OF CO

Call: TOLL FREE 1-800-227-2600

No. By Date Approval

OTTE-BERKELEY GROUPE, IN
STRE LEARNEON BENVE
COLTON, CA 82224-3000
TEL (80) 370-041 AND (80) 370-131
Kenth (80) 370-041 AND (80) 370-131
Kenth (80 ZONE 4 AS SHOWN

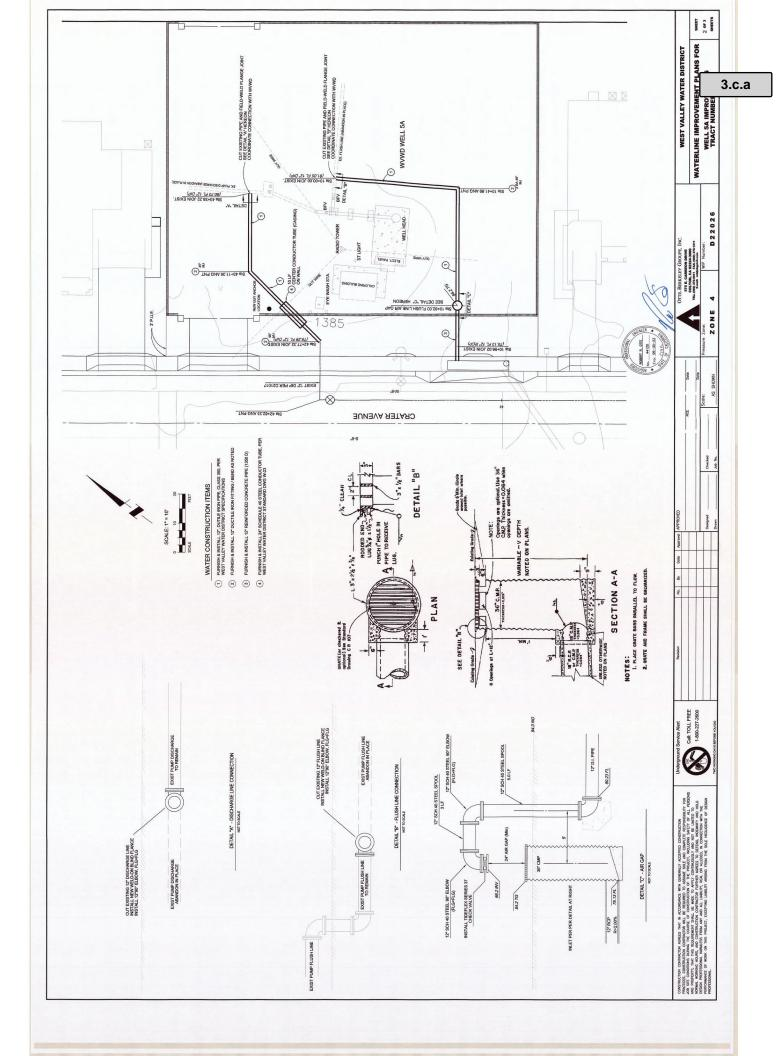
IS FOR 3.c.a WATERLINE IMPROVEMENT

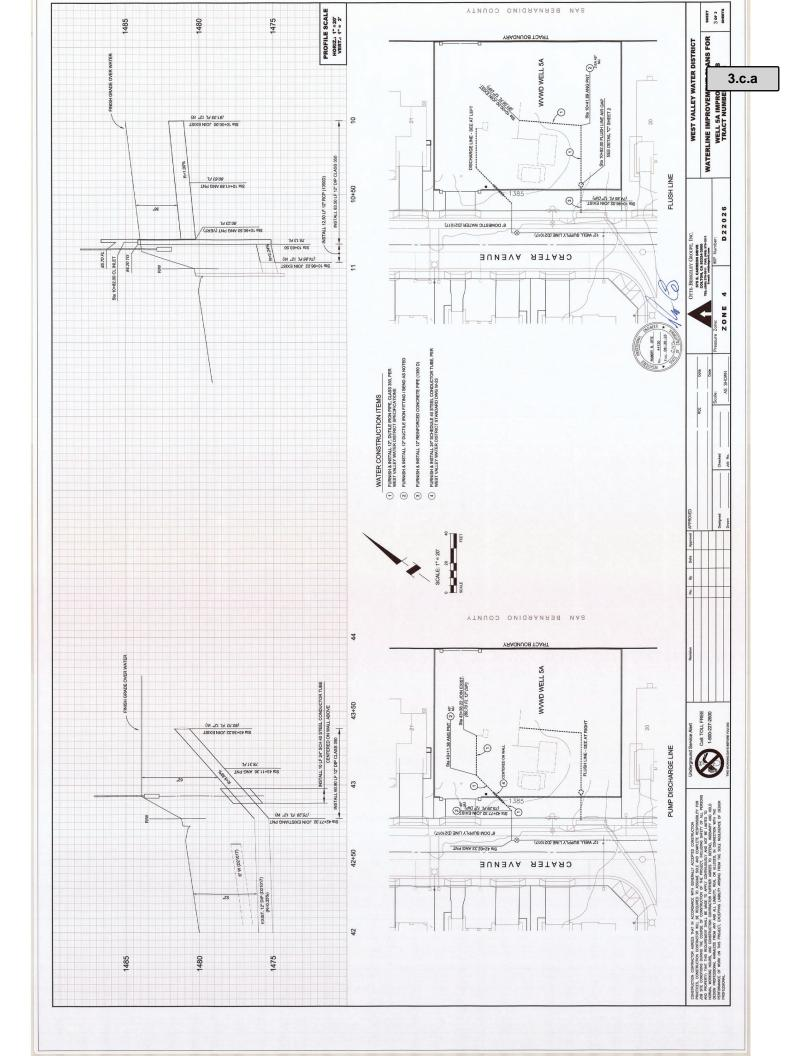
WELL 5A IMPROV TRACT NUMBER

D22026

SHEET 1 OF 3 SHEETS

WEST VALLEY WATER DISTRICT





# Exhibit C

(to be provided at later date)

# Exhibit D



# CALENDAR YEAR 2022 HOLIDAY SCHEDULE

HOLIDAY	DAY OBSERVED
---------	--------------

New Year's Day Friday, December 31, 2021

Martin Luther King Jr. Day Monday, January 17, 2022

Presidents Day Monday, February 21, 2022

Memorial Day Monday, May 30, 2022

Independence Day Monday, July 4, 2022

Labor Day Monday, September 5, 2022

Veterans Day Friday, November 11, 2022

Thanksgiving Day Thursday, November 24, 2022

Day after Thanksgiving Friday, November 25, 2022

Day before Christmas Friday, December 23, 2022

Christmas Day Monday, December 26, 2022

New Year's Eve Friday, December 30, 2022



#### BOARD OF DIRECTORS ENGINEERING, OPERATIONS AND PLANNING COMMITTEE STAFF REPORT

DATE: July 13, 2022

TO: Engineering, Operations and Planning Committee

FROM: Van Jew, Acting General Manager

SUBJECT: CONSIDER A GRANT OF EASEMENT FROM AG EHC II (LEN) CA 2

L.P., FOR GARDENS AT THE ARBORETUM TRACT 20362 LOT 5.

#### **BACKGROUND:**

AG EHC II (LEN) CA 2 L.P., ("Developer") is the owner of land located north of Casa Grande Avenue, east of Cypress Avenue and west of Sierra Avenue in the City of Fontana, known as Gardens at the Arboretum, Tract 20362 Lot 5 ("Development") as shown in Exhibit A. In developing this land, the Developer is required to construct new 8-inch water lines within private streets to allow for new domestic, fire and irrigation connections in the tract.

#### **DISCUSSION:**

West Valley Water District ("District") is being provided a Grant of Easement for future water facility construction, inspection, maintenance, replacement, and removal activity within the Development. Attached as Exhibit B is a copy of the proposed Grant of Easement, showing the full extent of the easement and legal description.

#### **FISCAL IMPACT:**

No fiscal impact to the District.

#### **STAFF RECOMMENDATION:**

Staff recommends that the Committee forward a recommendation to the Board of Directors to execute the Grant of Easement from AG EHC II (LEN) CA 2 L.P., to West Valley Water District for Gardens at the Arboretum Tract 20362 Lot 5.

Respectfully Submitted,

# Van Jew

Van Jew, Acting General Manager

DG:ls

#### ATTACHMENT(S):

- 1. Exhibit A Aerial Map
- 2. Exhibit B Grant of Easement

## **EXHIBIT A**



Gardens at Arboretum Tract 20362 (Lot 5)

### **EXHIBIT B**

## RECORDING REQUESTED BY AND WHEN RECORDED RETURN TO:

WEST VALLEY WATER DISTRICT P.O. BOX 920 RIALTO, CA 92377-0920

ATTENTION: GENERAL MANAGER

THIS DOCUMENT MUST BE SIGNED IN THE PRSENCE OF NOTARY & NOTARIZED

		No Recording Fee required Pursuant to Government Code Section 27383
<b>APN:</b>	111801107	

#### **GRANT OF EASEMENT**

FOR VALUABLE CONSIDERATION, receipt of which is hereby acknowledged AG EHC II (LEN) CA 2 LP ("GRANTOR") does hereby grant to WEST VALLEY WATER DISTRICT, a county water district, its successors and assigns ("GRANTEE") a perpetual non-exclusive easement and right of way to construct, enlarge, reconstruct, remove and replace, operate, inspect, maintain, repair, improve and relocate for pipelines for the transmission of water, connections, devises and appurtenances in, on, over, under, upon, along, through and across the property hereinafter described, together with reasonable right of access to and from said easement for purposes of exercising the rights granted in said easement.

Said easement shall be in, under, over, and across that certain property situated in the County of San Bernardino, State of California, described as follows:

#### (SEE EXHIBITS "A" & "B" ATTACHED HERETO AND MADE A PART HEREOF)

The foregoing easement shall include:

- (a) The temporary use of such adjacent land of Grantor as is necessary to install the facilities provided for under the term of the easement granted herein; and
- (b) The right to enter upon and pass and repass over and along said strip or strips of land, and to deposit tools, implements and other materials thereon by Grantee, its officers, agents and employees, and by persons under contract to construct said pipeline or pipelines, and their employees, whenever necessary for the purpose of exercising the rights herein granted.

Grantor retains the right to the use of the land described herein except as to any use in derogation of the easement contained herein, and specifically agrees that no trees shall be planted thereon and, no buildings or other structures of any kind will be placed, constructed, or maintained over the real property described herein. Any work by Grantor, or any one working through or under Grantor, affecting the surface or subsurface of the ground subject to this easement shall be performed only after giving written notice by certified mail, postage paid, addressed to Grantee as its business office setting forth the proposed changes in detail. Such notice is to be given to the Grantee at least thirty (30) business days prior to commencement of such work and is subject to approval by Grantee. Notwithstanding the foregoing, the surface of the ground with respect to the distance from the ground surface to the top of any pipes, as of the date of this easement, shall not be changed by any party other than Grantee, if it results in:

(a) "Cutting or removing the soil which leave less than thirty (30) inches of soil over the top of any pipe; and

(b) "Hauling" in of soil or "filling" which will leave more than ten (10) feet of soil over the top of any pipe.

It is understood that the permanent easements and the rights of way above described shall be acquired subject to the rights of the Grantor, Grantor's successors, heir and assigns, to use the surface of the real property within the boundaries of such easements and rights of way. It is understood that any use of the surface rights by Grantor, and Grantor's successors, heirs and assigns, shall be deemed a continuing permissive use allowed by Grantee, its successors, heirs and assigns, and each successor-in-interest of the Grantor, by acceptance of a conveyance of said property or interest therein admits and agrees that any such use is a continuing permissive use. It is understood that each and every right and privilege hereby granted is free and alienable.

Notwithstanding the foregoing, it is understood and agreed that this Grant of Easement shall not be construed as a Grant of fee title.

Grantee, its successors and assigns, shall restore, or cause to be restored, the surface or subsurface of the real property hereinabove described to the condition said property was in as of the time of performance of any enlargement, construction, reconstruction, removal and replacement, operation, inspection, maintenance, repair, improvement and relocation, and such restoration shall be performed with due diligence and dispatch.

IN WITNESS THEREOF, this instrument has been executed the day of		_, 2022.
GRANTOR(S):		
BY:		_
NAME:		

#### ALL CAPACITY ACKNOWLEDGEMENT

A notary public or other officer completing this certificate verifies only the identity of the individual who signed the document to which this certificate is attached, and not the truthfulness, accuracy, or validity of that document.

STATE OF CALIFORNIA COUNTY OF				
On	, before me,	(Name and title	of the officer)	,
personally appeared me on the basis of satisfactor instrument and acknowledged and that by his/her/their sign person(s) acted, executed the I certify under <b>PENALTY O</b> is true and correct.  WITNESS my hand and office	to me that he/she/the nature(s) on the instru- instrument.  F PERJURY under t	ey executed the sument the person	same in his/her/thei on(s), or the entity	ir authorized capacity (ies), upon behalf of which the
Signature			-	
(SEAL)				

WATER EASEMENT LEGAL DESCRIPTION

#### PARCEL"A" CON'T

THENCE SOUTH 89°19'29" WEST, A DISTANCE OF 57.11 FEET;

THENCE SOUTH 00°40'31" EAST, A DISTANCE OF 2.31 FEET;

THENCE SOUTH 89°19'29" WEST, A DISTANCE OF 8.00 FEET;

THENCE NORTH 00°40'31" WEST, A DISTANCE OF 2.31 FEET;

THENCE SOUTH 89°19'29" WEST, A DISTANCE OF 284.65 FEET;

THENCE SOUTH 00°40'31" EAST, A DISTANCE OF 1.77 FEET:

THENCE SOUTH 89°19'29" WEST. A DISTANCE OF 8.00 FEET:

THENCE NORTH 00°40'31" WEST, A DISTANCE OF 1.77 FEET;

THENCE SOUTH 89°19'29" WEST, A DISTANCE OF 140.50 FEET TO THE WESTERLY LINE OF SAID LOT 6;

**THENCE** NORTHERLY ALONG SAID WESTERLY LINE, NORTH 00°40'31" WEST, A DISTANCE OF 24.88 FEET;

THENCE NORTH 89°19'29" EAST, A DISTANCE OF 83.08 FEET;

THENCE NORTH 00°40'31" WEST, A DISTANCE OF 59.88 FEET;

THENCE SOUTH 89°19'29" WEST, A DISTANCE OF 19.63 FEET;

**THENCE** NORTH 00°40'31" WEST, A DISTANCE OF 66.17 FEET TO A POINT HEREINAFTER REFERRED TO AS POINT "A":

**THENCE** CONTINUING ALONG SAID LINE NORTH 00°40'31" WEST, A DISTANCE OF150.93 FEET TO A POINT HEREINAFTER REFERRED TO AS POINT "B":

**THENCE** CONTINUING ALONG SAID LINE NORTH 00°40'31" WEST, A DISTANCE OF 132.00 FEET TO A POINT HEREINAFTER REFERRED TO AS POINT "C";

THENCE CONTINUING ALONG SAID LINE NORTH 00°40'31" WEST, A DISTANCE OF116.93 FEET;

OWNER NAME: AG EHC II (LEN)CA 2, L.P.,

A DELAWARE LIMITE PARTNERSHIP

PRERARED BY: K&A ENGINEERING

357 N. SHERIDAN ST.

CORONA, CA 92887 2 OF 5 DATE PREPARED: JUNE 3, 2022

WATER EASEMENT LEGAL DESCRIPTION

#### PARCEL"A" CON'T

THENCE SOUTH 89°19'29" WEST, A DISTANCE OF 24.00 FEET;

THENCE NORTH 00°40'31" WEST, A DISTANCE OF 16.87 FEET;

THENCE SOUTH 89°19'29" WEST, A DISTANCE OF 39.45 FEET, TO THE WESTERLY LINE OF SAID LOT 6;

THENCE ALONG SAID WESTERLY LINE, NORTH 00°40'31" WEST, A DISTANCE OF 10.00 FEET;

THENCE NORTH 89°19'29" EAST, A DISTANCE OF 24.00 FEET;

**THENCE** NORTH 00°40'31" WEST, A DISTANCE OF 76.59 FEET TO THE NORTHERLY LINE OF SAID LOT 6, POINT ALSO BEING ON THE SOUTHERLY RIGHT OF WAY LINE OF THE GARDENS (34.00 FEET HALF WIDTH);

THENCE ALONG SAID NORTHERLY LINE, NORTH 89°19'29" EAST, A DISTANCE OF 10.00 FEET;

THENCE SOUTH 00°40'31" EAST, A DISTANCE OF 68.10 FEET;

THENCE NORTH 89°19'29" EAST, A DISTANCE OF 19.71 FEET;

THENCE SOUTH 00°40'31" EAST, A DISTANCE OF 1.37 FEET;

THENCE NORTH 89°19'29" EAST, A DISTANCE OF 499.06 FEET;

THENCE SOUTH 00°40'31" EAST, A DISTANCE OF 4.13 FEET;

THENCE NORTH 89°19'29" EAST, A DISTANCE OF 10.00 FEET;

THENCE SOUTH 00°40'31" EAST, A DISTANCE OF 11.00 FEET;

**THENCE** SOUTH 89°19'29" WEST, A DISTANCE OF 10.00 FEET;

THENCE SOUTH 00°40'31" EAST, A DISTANCE OF 16.87 FEET;

THENCE SOUTH 89°19'29" WEST, A DISTANCE OF 120.62 FEET;

OWNER NAME: AG EHC II (LEN)CA 2, L.P.,

A DELAWARE LIMITE PARTNERSHIP

PRERARED BY: K&A ENGINEERING

357 N. SHERIDAN ST.

CORONA, CA 92887 3 OF 5 DATE PREPARED: JUNE 3, 2022

WATER EASEMENT LEGAL DESCRIPTION

#### PARCEL"A" CON'T

**THENCE** SOUTH 00°40'31" EAST, A DISTANCE OF 118.93 FEET;

THENCE NORTH 89°19'29" EAST, A DISTANCE OF 150.70 FEET TO THE TRUE POINT OF BEGINNING.

CONTAINING 197,431 SQUARE FEET OR 4.532 ACRES, MORE OR LESS

**EXCEPTING THEREFROM THOSE PORTIONS AS DESCRIBED BELOW:** 

#### **EXCEPTION PARCEL 1**

**COMMENCING** AT THE AFOREMENTIONED POINT "A";

THENCE NORTH 89°19'29" EAST, A DISTANCE OF 29.63 FEET TO THE TRUE POINT OF BEGINNING:

**THENCE** CONTINUE EASTERLY ALONG SAID LINE, NORTH 89°19'29" EAST, A DISTANCE OF 329.07 FEET:

THENCE SOUTH 00°40'31" EAST, A DISTANCE OF 118.93 FEET;

THENCE SOUTH 89°19'29" WEST, A DISTANCE OF 329.07 FEET;

THENCE NORTH 00°40'31" WEST, A DISTANCE OF 118.93 FEET TO THE TRUE POINT OF BEGINNING .

CONTAINING: 39,137 SQUARE FEET OR 0.900 ACRES, MORE OR LESS

#### **EXCEPTION PARCEL 2**

**COMMENCING** AT THE AFOREMENTIONED POINT "B";

THENCE NORTH89°19'29" EAST, A DISTANCE OF 29.62 FEET TO THE TRUE POINT OF BEGINNING;

**THENCE** CONTINUE EASTERLY ALONG SAID LINE, NORTH 89°19'29" EAST, A DISTANCE OF 329.07 FEET;

THENCE SOUTH 00°40'31" EAST, A DISTANCE OF 118.93 FEET;

THENCE SOUTH 89°19'29" WEST, A DISTANCE OF 329.07 FEET;

OWNER NAME: AG EHC II (LEN)CA 2, L.P.,

A DELAWARE LIMITE PARTNERSHIP

PRERARED BY: K&A ENGINEERING

357 N. SHERIDAN ST.

CORONA, CA 92887 4 OF 5 DATE PREPARED: JUNE 3, 2022

WATER EASEMENT LEGAL DESCRIPTION

#### **EXCEPTION PARCEL 2 CON'T**

THENCE NORTH 00°40'31" WEST, A DISTANCE OF 99.93 FEET;

**THENCE** NORTH 89°19'29" EAST, A DISTANCE OF 4.31 FEET;

THENCE NORTH 00°40'31" WEST, A DISTANCE OF 6.00 FEET;

THENCE SOUTH 89°19'29" WEST, A DISTANCE OF 4.31 FEET;

THENCE NORTH 00°40'31" WEST, A DISTANCE OF 13.00 FEET TO TRUE POINT OF BEGINNING.

CONTAINING: 39,111 SQUARE FEET OR 0.898 ACRES, MORE OR LESS

#### **EXCEPTION PARCEL 3**

**COMMENCING** AT THE AFOREMENTIONED POINT "C":

THENCE NORTH 89°19'29" EAST, A DISTANCE OF 29.62 FEET TO THE TRUE POINT OF BEGINNING;

THENCE NORTH 00°40'31" WEST, A DISTANCE OF 118.93 FEET;

THENCE NORTH8 9°19'29" EAST, A DISTANCE OF 329.07 FEET;

THENCE SOUTH 00°40'31" EAST, A DISTANCE OF 118.93 FEET;

THENCE SOUTH 89°19'29" WEST, A DISTANCE OF 329.07 FEET TO THE TRUE POINT OF BEGINNING.

CONTAINING: 39,137 SQUARE FEET OR 0.899 ACRES, MORE OR LESS

**EXHIBIT "B"**: ATTACHED HERETO AND MADE A PART THEREOF.

SUBJECT TO: COVENANTS, RESERVATIONS, RESTRICTIONS, RIGHT-OF-WAY AND EASEMENTS OF

RECORD, IF ANY.

ROBERT SCIPIOBLUME

DATE

P.L.S. NO. 9154

OWNER NAME: AG EHC II (LEN)CA 2, L.P.,

A DELAWARE LIMITE PARTNERSHIP

PRERARED BY: K&A ENGINEERING

357 N. SHERIDAN ST.

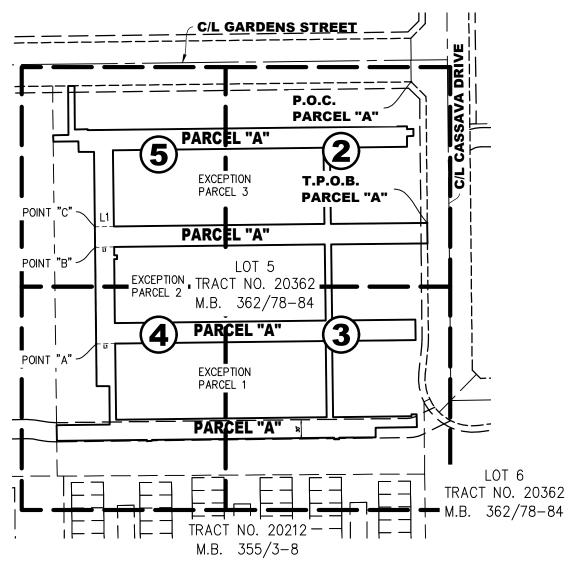
CORONA, CA 92887 1 OF 5

DATE PREPARED: JUNE 3, 2022

No. 9154

WATER EASEMENT

LOCATED IN SECTION 19, TOWNSHIP 1 NORTH, RANGE 5 WEST, S.B.M.





EXISTING EASEMENT FOR SIDEWALK AND LANDSCAPE PURPOSES PER TRACT NO. 20362 M.B. 362/78-84



EXISTING EASEMENT FOR STORM DRAINAGE PURPOSES PER TRACT NO. 20362 M.B. 362/78-84

SCALE: 1"=200'

#### AREA:

PARCEL A = 197,431 SF OR 0.920 AC

EXCEPTION PARCEL 1 = 39,137 SF OR 0.900 AC

EXCEPTION PARCEL 2 = 39,111 SF OR 0.899 AC

EXCEPTION PARCEL 3 = 39,137 SF OR 0.900 AC

#### NOTES:

[ ] RECORD DATA PER TRACT NO. 20362 M.B. 362/78-84 SEE SHEET 1 FOR EASEMENTS



**ENGINEERING** LAND PLANNING

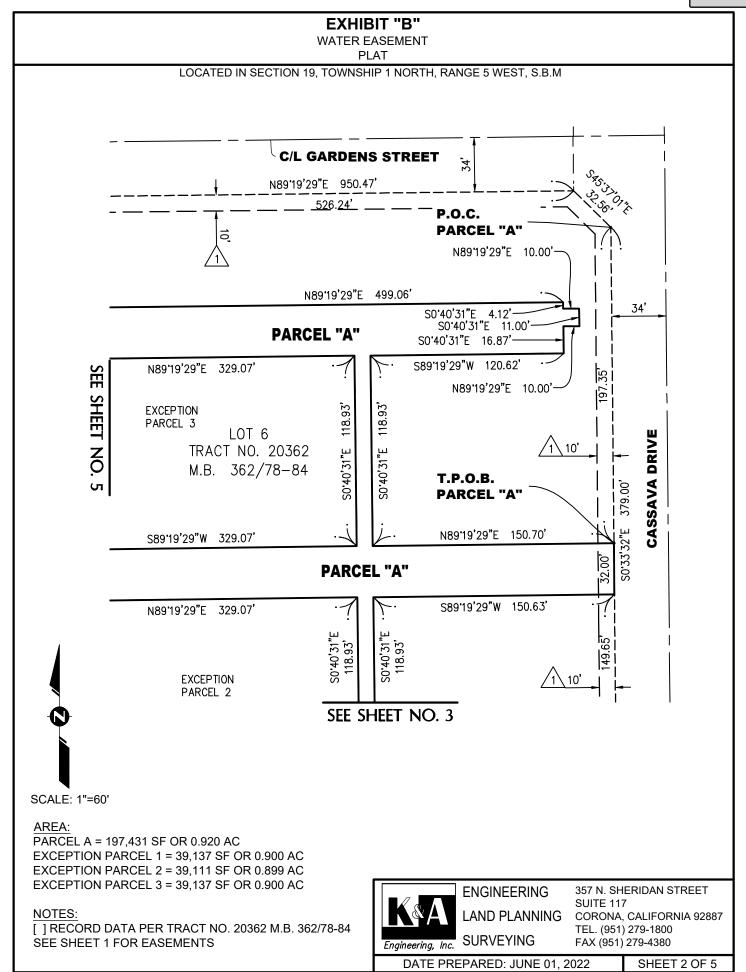
357 N. SHERIDAN STREET **SUITE 117** 

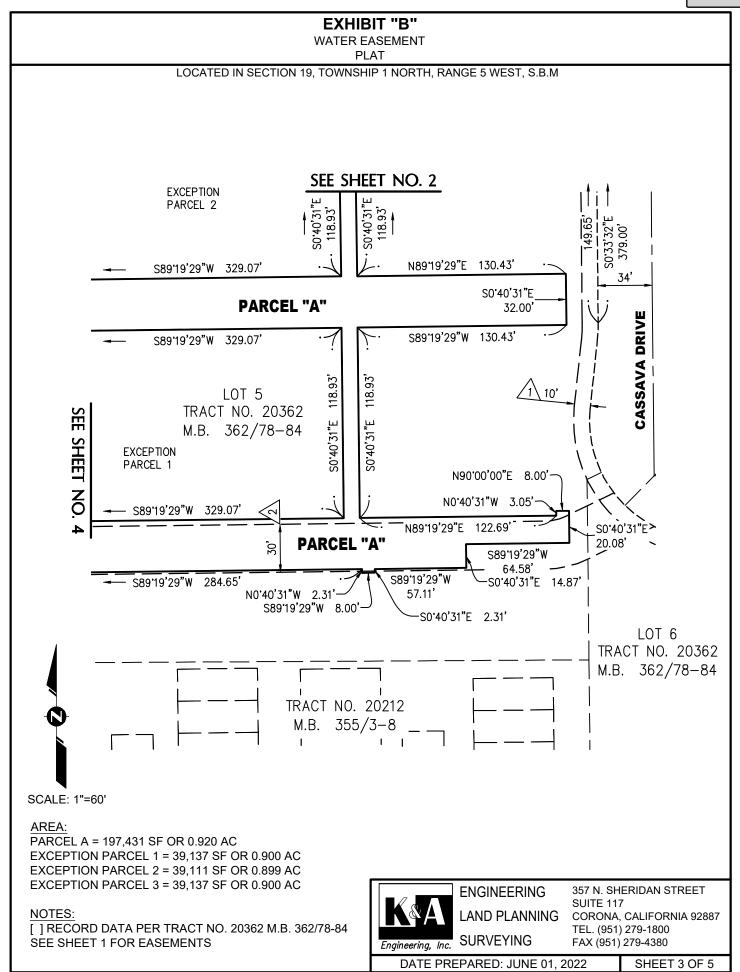
No. 9154

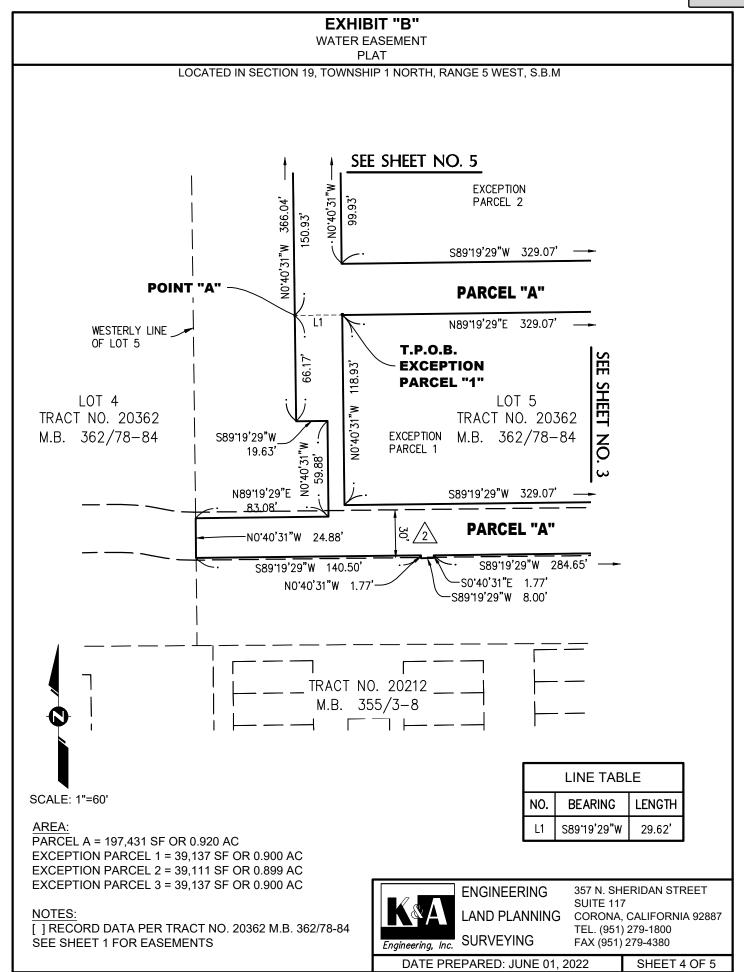
CORONA, CALIFORNIA 92887 TEL. (951) 279-1800 FAX (951) 279-4380

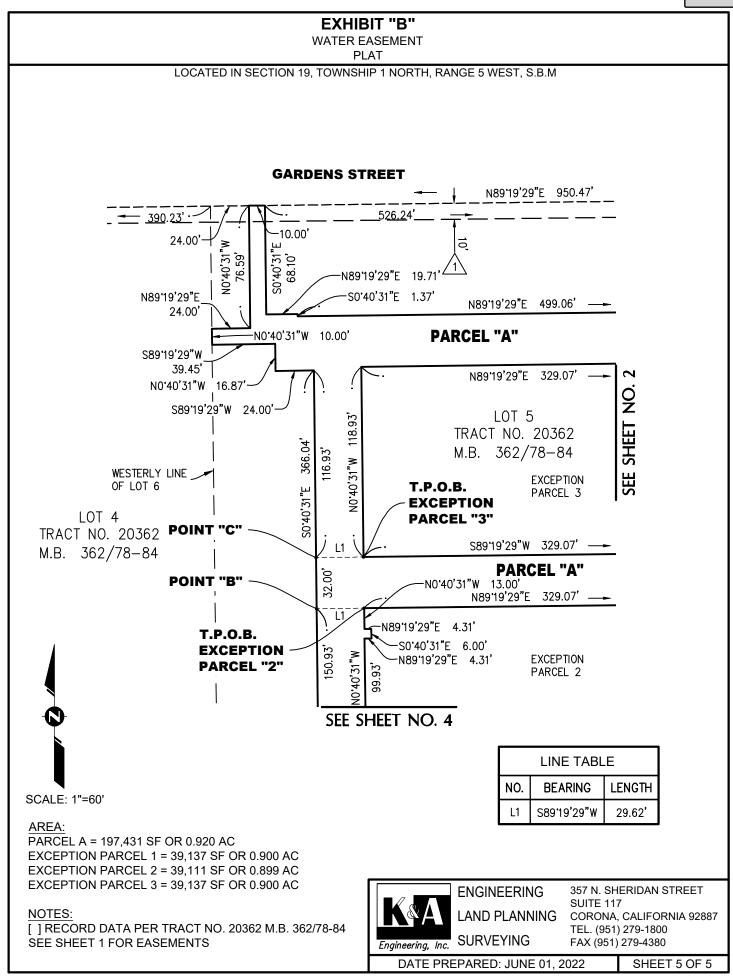
DATE PREPARED: JUNE 01, 2022

SHEET 1 OF 5











#### BOARD OF DIRECTORS ENGINEERING, OPERATIONS AND PLANNING COMMITTEE STAFF REPORT

DATE: July 13, 2022

TO: Engineering, Operations and Planning Committee

FROM: Van Jew, Acting General Manager

SUBJECT: CONSIDER A GRANT OF EASEMENT FROM AG EHC II (LEN) CA 2

L.P., FOR GARDENS AT THE ARBORETUM TRACT 20362 LOT 6

#### **BACKGROUND:**

AG EHC II (LEN) CA 2 L.P., ("Developer") is the owner of land located north of Casa Grande Avenue, east of Cypress Avenue and west of Sierra Avenue in the City of Fontana, known as Gardens at the Arboretum, Tract 20362 Lot 6 ("Development") as shown in Exhibit A. In developing this land, the Developer is required to construct new 8-inch water lines within private streets to allow for new domestic, fire and irrigation connections in the tract.

#### **DISCUSSION:**

West Valley Water District ("District") is being provided a Grant of Easement for future water facility construction, inspection, maintenance, replacement, and removal activity within the Development. Attached as Exhibit B is a copy of the proposed Grant of Easement, showing the full extent of the easement and legal description.

#### **FISCAL IMPACT:**

No fiscal impact to the District.

#### **STAFF RECOMMENDATION:**

Staff recommends that the Committee forward a recommendation to the Board of Directors to execute the Grant of Easement from AG EHC II (LEN) CA 2 L.P., to West Valley Water District for Gardens at the Arboretum Tract 20362 Lot 6.

Respectfully Submitted,

# Van Jew

Van Jew, Acting General Manager

DG:ls

#### ATTACHMENT(S):

- 1. Exhibit A Aerial Map
- 2. Exhibit B Grant of Easement

## **EXHIBIT A**





Gardens at Arboretum Tract 20362 (Lot 6)

### **EXHIBIT B**

## RECORDING REQUESTED BY AND WHEN RECORDED RETURN TO:

WEST VALLEY WATER DISTRICT P.O. BOX 920 RIALTO, CA 92377-0920

ATTENTION: GENERAL MANAGER

THIS DOCUMENT MUST BE SIGNED IN THE PRSENCE OF NOTARY & NOTARIZED

		No Recording Fee required Pursuant to Government Code Section 27383
<b>APN:</b>	<u>111801106</u>	

#### **GRANT OF EASEMENT**

FOR VALUABLE CONSIDERATION, receipt of which is hereby acknowledged AG EHC II (LEN) CA 2 LP ("GRANTOR") does hereby grant to WEST VALLEY WATER DISTRICT, a county water district, its successors and assigns ("GRANTEE") a perpetual non-exclusive easement and right of way to construct, enlarge, reconstruct, remove and replace, operate, inspect, maintain, repair, improve and relocate for pipelines for the transmission of water, connections, devises and appurtenances in, on, over, under, upon, along, through and across the property hereinafter described, together with reasonable right of access to and from said easement for purposes of exercising the rights granted in said easement.

Said easement shall be in, under, over, and across that certain property situated in the County of San Bernardino, State of California, described as follows:

#### (SEE EXHIBITS "A" & "B" ATTACHED HERETO AND MADE A PART HEREOF)

The foregoing easement shall include:

- (a) The temporary use of such adjacent land of Grantor as is necessary to install the facilities provided for under the term of the easement granted herein; and
- (b) The right to enter upon and pass and repass over and along said strip or strips of land, and to deposit tools, implements and other materials thereon by Grantee, its officers, agents and employees, and by persons under contract to construct said pipeline or pipelines, and their employees, whenever necessary for the purpose of exercising the rights herein granted.

Grantor retains the right to the use of the land described herein except as to any use in derogation of the easement contained herein, and specifically agrees that no trees shall be planted thereon and, no buildings or other structures of any kind will be placed, constructed, or maintained over the real property described herein. Any work by Grantor, or any one working through or under Grantor, affecting the surface or subsurface of the ground subject to this easement shall be performed only after giving written notice by certified mail, postage paid, addressed to Grantee as its business office setting forth the proposed changes in detail. Such notice is to be given to the Grantee at least thirty (30) business days prior to commencement of such work and is subject to approval by Grantee. Notwithstanding the foregoing, the surface of the ground with respect to the distance from the ground surface to the top of any pipes, as of the date of this easement, shall not be changed by any party other than Grantee, if it results in:

(a) "Cutting or removing the soil which leave less than thirty (30) inches of soil over the top of any pipe; and

(b) "Hauling" in of soil or "filling" which will leave more than ten (10) feet of soil over the top of any pipe.

It is understood that the permanent easements and the rights of way above described shall be acquired subject to the rights of the Grantor, Grantor's successors, heir and assigns, to use the surface of the real property within the boundaries of such easements and rights of way. It is understood that any use of the surface rights by Grantor, and Grantor's successors, heirs and assigns, shall be deemed a continuing permissive use allowed by Grantee, its successors, heirs and assigns, and each successor-in-interest of the Grantor, by acceptance of a conveyance of said property or interest therein admits and agrees that any such use is a continuing permissive use. It is understood that each and every right and privilege hereby granted is free and alienable.

Notwithstanding the foregoing, it is understood and agreed that this Grant of Easement shall not be construed as a Grant of fee title.

Grantee, its successors and assigns, shall restore, or cause to be restored, the surface or subsurface of the real property hereinabove described to the condition said property was in as of the time of performance of any enlargement, construction, reconstruction, removal and replacement, operation, inspection, maintenance, repair, improvement and relocation, and such restoration shall be performed with due diligence and dispatch.

IN WITNESS THEREOF, this instrument has been executed the day of		_, 2022.
GRANTOR(S):		
BY:		_
NAME:		

#### ALL CAPACITY ACKNOWLEDGEMENT

A notary public or other officer completing this certificate verifies only the identity of the individual who signed the document to which this certificate is attached, and not the truthfulness, accuracy, or validity of that document.

STATE OF CALIFORNIA COUNTY OF			
On	, before me,(N	Name and title of the officer)	
personally appeared me on the basis of satisfacting instrument and acknowledge and that by his/her/their signerson(s) acted, executed the	etory evidence to be the ped to me that he/she/they exgnature(s) on the instrumente instrument.  OF PERJURY under the later the later than the later thas the later than the later than the later than the later than th	person(s) whose name(s) is/are sub- xecuted the same in his/her/their aut ent the person(s), or the entity upo- aws of the State of California that the	who proved to escribed to the within chorized capacity (ies), n behalf of which the
Signature			
(SEAL)			

### WATER EASEMENT LEGAL DESCRIPTION

THAT PORTION OF LOT 6 OF TRACT NO. 20362 RECORDED IN BOOK 362 OF MAPS, PAGES 78 THROUGH 84, INCLUSIVE, OF OFFICIAL RECORDS OF THE COUNTY OF SAN BERNARDINO, STATE OF CALIFORNIA, LYING WITHIN SECTION 19, TOWNSHIP 1 NORTH, RANGE 5 WEST, S.B.M., MORE PARTICULARLY DESCRIBED AS FOLLOWS:

#### PARCEL"A"

**COMMENCING** AT THE NORTHWESTERLY TERMINUS OF THAT CERTAIN COURSE IN THE WESTERLY RIGHT OF WAY LINE OF MONTELENA ROAD (34.00 FEET HALF WIDTH) OF TRACT NO. 20362, SHOWN AS "NORTH 00°33'32" WEST 365.43 FEET ON MAP OF SAID TRACT 20362 FILED IN BOOK XXX, PAGES XX-XX OF MAPS IN COUNTY OF SAN BERNARDINO, STATE OF CALIFORNIA;

**THENCE** SOUTHERLY ALONG SAID RIGHT OF WAY LINE, SOUTH 0°33'32" EAST, A DISTANCE OF 62.25 FEET TO THE **TRUE POINT OF BEGINNING**;

THENCE SOUTH 89°26'28" WEST, A DISTANCE OF 172.50 FEET

**THENCE** NORTH 00°33'32" WEST, A DISTANCE OF 2.00 FEET;

THENCE SOUTH 89°26'28" WEST, A DISTANCE OF 6.00 FEET;

**THENCE** SOUTH 00°33'32" EAST, A DISTANCE OF 2.00 FEET;

THENCE SOUTH 89°26'28" WEST, A DISTANCE OF 162.65 FEET;

THENCE SOUTH 00°33'32" EAST, A DISTANCE OF 17.12 FEET;

THENCE NORTH 89°26'28" EAST, A DISTANCE OF 31.77 FEET;

**THENCE** SOUTH 00°33'32" EAST, A DISTANCE OF 188.38 FEET TO A POINT HEREINAFTER REFERRED TO AS POINT "A":

THENCE CONTINUING ALONG SAID LINE, SOUTH 00°33'32" EAST, A DISTANCE OF 233.67 FEET;

THENCE SOUTH 45°33'32" EAST, A DISTANCE OF 8.14 FEET;

**THENCE** SOUTH 21°06'14" WEST, A DISTANCE OF 29.59 FEET;

**THENCE** SOUTH 68°53'46" EAST, A DISTANCE OF 6.00 FEET;

OWNER NAME: AG EHC II (LEN)CA 2, L.P.,

A DELAWARE LIMITE PARTNERSHIP

PRERARED BY: K&A ENGINEERING

357 N. SHERIDAN ST.

CORONA, CA 92887 1 OF 4 DATE PREPARED: JUNE 1, 2022

WATER EASEMENT LEGAL DESCRIPTION

#### PARCEL"A" CON'T

**THENCE** NORTH 21°06'14" EAST, A DISTANCE OF 8.94 FEET TO THE BEGINNING OF A NON-TANGENT CURVE, CONCAVE NORTHERLY HAVING A RADIUS OF 37.00 FEET TO WHICH A RADIAL LINE BEARS NORTH 21°06'14" EAST:

**THENCE** EASTERLY ALONG SAID CURVE, THROUGH A CENTRAL ANGLE OF 194°55'43", A DISTANCE OF 32.71 FEET;

THENCE NORTH 89°26'28" EAST, A DISTANCE OF 208.17 FEET;

THENCE NORTH 00°33'32" WEST, A DISTANCE OF 22.00 FEET;

THENCE NORTH 89°26'28" EAST, A DISTANCE OF 5.00 FEET;

THENCE NORTH 00°33'24" WEST, A DISTANCE OF 7.00 FEET;

**THENCE** SOUTH 89°26'28" WEST, A DISTANCE OF 26.67 FEET;

THENCE NORTH 00°33'32" WEST, A DISTANCE OF 239.75 FEET;

**THENCE** NORTH 89°26'28" EAST, A DISTANCE OF 100.75 FEET TO THE WESTERLY LINE OF SAID RIGHT OF LINE:

**THENCE** NORTHERLY ALONG SAID WESTERLY RIGHT OF WAY LINE, NORTH 00°33'32" WEST, A DISTANCE OF 29.00 FEET:

THENCE SOUTH 89°26'28" WEST, A DISTANCE OF 240.50 FEET;

THENCE NORTH 00°33'32" WEST, A DISTANCE OF 2.34 FEET;

**THENCE** SOUTH 89°26'28" WEST, A DISTANCE OF 6.00 FEET;

**THENCE** SOUTH 00°33'32" EAST, A DISTANCE OF 2.34 FEET;

THENCE SOUTH 89°26'28" WEST, A DISTANCE OF 52.87 FEET;

THENCE NORTH 00°33'32" WEST, A DISTANCE OF 141.50 FEET;

**THENCE** NORTH 89°26'28" EAST, A DISTANCE OF 299.37 FEET;

OWNER NAME: AG EHC II (LEN)CA 2, L.P.,

A DELAWARE LIMITE PARTNERSHIP

PRERARED BY: K&A ENGINEERING

357 N. SHERIDAN ST.

CORONA, CA 92887 2 OF 4 DATE PREPARED: JUNE 1, 2022

WATER EASEMENT LEGAL DESCRIPTION

#### PARCEL"A" CON'T

THENCE NORTH 00°33'32" WEST, A DISTANCE OF 32.00 FEET TO THE TRUE POINT OF BEGINNING;

CONTAINING 77,539 SQUARE FEET OR 1.776 ACRES, MORE OR LESS

**EXCEPTING THEREFROM THOSE PORTIONS AS DESCRIBED BELOW:** 

#### **EXCEPTION PARCEL 1**

**COMMENCING** AT THE AFOREMENTIONED POINT "A";

THENCE NORTH 89°26'28" EAST, A DISTANCE OF 17.12 FEET TO THE TRUE POINT OF BEGINNING;

THENCE SOUTH 00°33'32" EAST, A DISTANCE OF 61.75 FEET

**THENCE** NORTH 89°26'28" EAST, A DISTANCE OF 7.00 FEET;

THENCE SOUTH 00°33'32" EAST, A DISTANCE OF 6.00 FEET;

THENCE SOUTH 89°26'28" WEST, A DISTANCE OF 7.00 FEET;

THENCE SOUTH 00°33'32" EAST, A DISTANCE OF 169.00 FEET;

THENCE NORTH 89°26'28" EAST, A DISTANCE OF 64.75 FEET;

THENCE NORTH 00°33'32" WEST, A DISTANCE OF 10.00 FEET;

THENCE NORTH 89°26'28" EAST, A DISTANCE OF 6.00 FEET;

**THENCE** SOUTH 00°33'32" EAST, A DISTANCE OF 10.00 FEET;

THENCE NORTH 89°26'28"EAST, A DISTANCE OF 88.75 FEET;

THENCE NORTH 00°33'32" WEST, A DISTANCE OF 185.92 FEET;

THENCE SOUTH 89°26'28" WEST, A DISTANCE OF 7.00 FEET;

OWNER NAME: AG EHC II (LEN)CA 2, L.P.,

A DELAWARE LIMITE PARTNERSHIP

PRERARED BY: K&A ENGINEERING

357 N. SHERIDAN ST.

CORONA, CA 92887 3 OF 4 DATE PREPARED: JUNE 1, 2022

WATER EASEMENT LEGAL DESCRIPTION

#### PARCEL"B" CON'T

**THENCE** NORTH 00°33'32" WEST, A DISTANCE OF 6.00 FEET;

THENCE NORTH 89°26'28" EAST, A DISTANCE OF 7.00 FEET;

THENCE NORTH 00°33'32" WEST, A DISTANCE OF 6.00 FEET;

THENCE NORTH 89°26'28" EAST, A DISTANCE OF 7.00 FEET ;THENCE NORTH 00°33'32" WEST, A DISTANCE OF 44.83 FEET;

THENCE SOUTH 89°26'28" WEST, A DISTANCE OF 159.50 FEET TO THE TRUE POINT OF BEGINNING;

CONTAINING 37,618 SQUARE FEET OR 0.864 ACRES, MORE OR LESS

**EXHIBIT "B"**: ATTACHED HERETO AND MADE A PART THEREOF.

SUBJECT TO: COVENANTS, RESERVATIONS, RESTRICTIONS, RIGHT-OF-WAY AND EASEMENTS OF

RECORD, IF ANY.

ROBERT SCIPIOBLUME P.L.S. NO. 9154

DATE



OWNER NAME: AG EHC II (LEN)CA 2, L.P.,

A DELAWARE LIMITE PARTNERSHIP

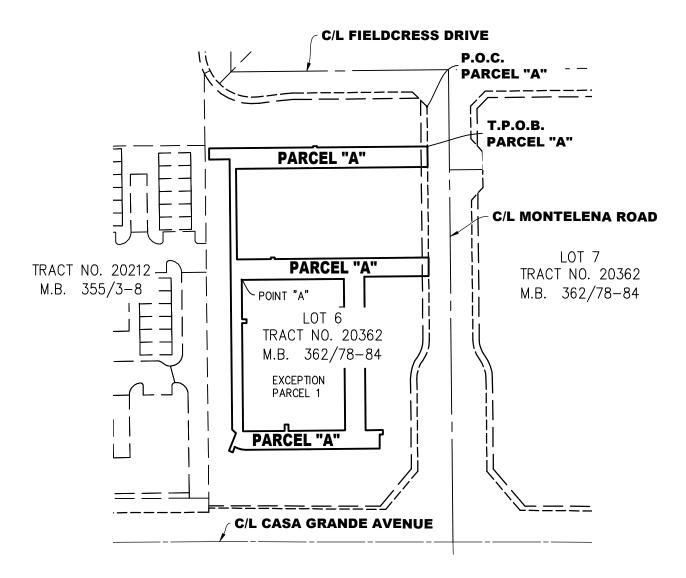
PRERARED BY: K&A ENGINEERING

357 N. SHERIDAN ST.

**CORONA, CA 92887** 4 OF 4 DATE PREPARED: JUNE 1, 2022

WATER EASEMENT PLAT

LOCATED IN SECTION 19, TOWNSHIP 1 NORTH, RANGE 5 WEST, S.B.M.



#### EASEMENT NOTE



EXISTING EASEMENT FOR SIDEWALK AND LANDSCAPE PURPOSES PER TRACT NO. 20362 M.B. 362/78-84



SCALE: 1"=200'

AREA:

PARCEL A = 77,539 SF OR 1.776 AC EXCEPTION PARCEL 1 = 37,618 SF OR 0.864 AC

NOTES:

[ ] RECORD DATA PER TRACT NO. 20362 M.B. 362/78-84 SEE SHEET 3 FOR EASEMENTS



ENGINEERING LAND PLANNING

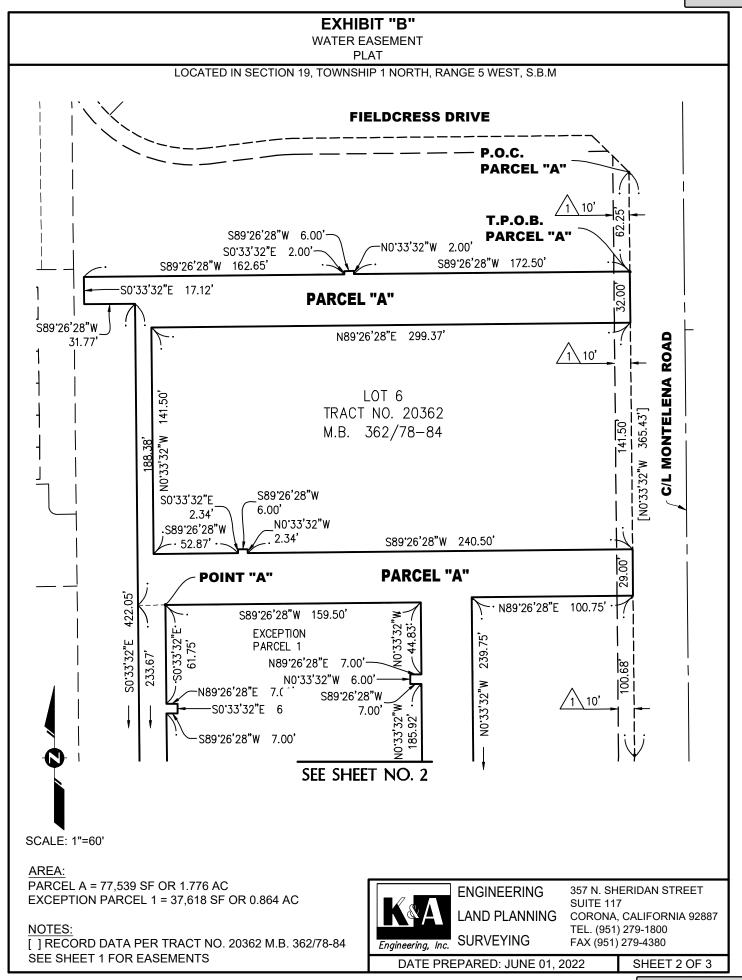
Engineering, Inc. SURVEYING

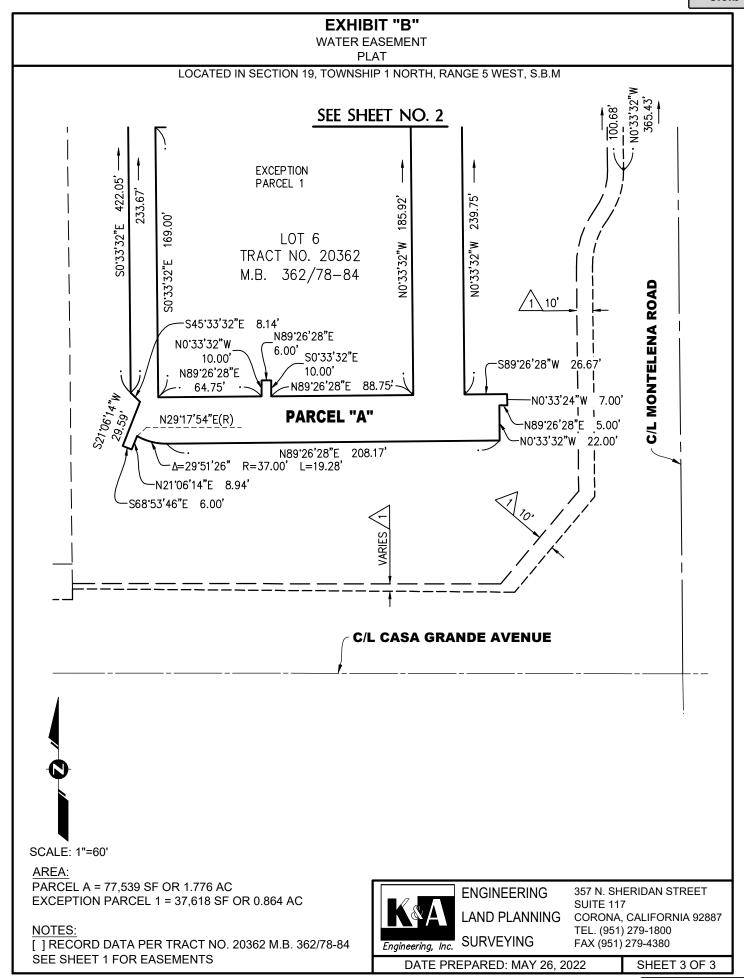
357 N. SHERIDAN STREET SUITE 117

CORONA, CALIFORNIA 92887 TEL. (951) 279-1800 FAX (951) 279-4380

DATE PREPARED: JUNE 01, 2022

SHEET 1 OF 3







#### BOARD OF DIRECTORS ENGINEERING, OPERATIONS AND PLANNING COMMITTEE STAFF REPORT

DATE: July 13, 2022

TO: Engineering, Operations and Planning Committee

FROM: Van Jew, Acting General Manager

SUBJECT: CONSIDER A GRANT OF EASEMENT FROM AG EHC II (LEN) CA 2

L.P., FOR GARDENS AT THE ARBORETUM TRACT 20363.

#### **BACKGROUND:**

AG EHC II (LEN) CA 2 L.P., ("Developer") is the owner of land located north of Casa Grande Avenue, east of Cypress Avenue and west of Sierra Avenue in the City of Fontana, known as Gardens at the Arboretum, Tract 20363 ("Development") as shown in Exhibit A. In developing this land, the Developer is required to construct new 8-inch water lines within private streets to allow for new domestic, fire and irrigation connections in the tract.

#### **DISCUSSION:**

West Valley Water District ("District") is being provided a Grant of Easement for future water facility construction, inspection, maintenance, replacement, and removal activity within the Development. Attached as Exhibit B is a copy of the proposed Grant of Easement, showing the full extent of the easement and legal description.

#### **FISCAL IMPACT:**

No fiscal impact to the District.

#### STAFF RECOMMENDATION:

Staff recommends that the Committee forward a recommendation to the Board of Directors to execute the Grant of Easement from AG EHC II (LEN) CA 2 L.P., to West Valley Water District for Gardens at the Arboretum Tract 20363.

Respectfully Submitted,

# Van Jew

Van Jew, Acting General Manager

DG:ls

#### ATTACHMENT(S):

- 1. Exhibit A Aerial Map
- 2. Exhibit B Grant of Easement

## **EXHIBIT A**



# Gardens at Arboretum Tract 20363 **Exhibit A**



## **EXHIBIT B**

## RECORDING REQUESTED BY AND WHEN RECORDED RETURN TO:

WEST VALLEY WATER DISTRICT P.O. BOX 920 RIALTO, CA 92377-0920

ATTENTION: GENERAL MANAGER

THIS DOCUMENT MUST BE SIGNED IN THE PRSENCE OF NOTARY & NOTARIZED

		No Recording Fee required Pursuant to Government Code Section 27383
APN:	111801111	

#### **GRANT OF EASEMENT**

FOR VALUABLE CONSIDERATION, receipt of which is hereby acknowledged AG EHC II (LEN) CA 2 LP ("GRANTOR") does hereby grant to WEST VALLEY WATER DISTRICT, a county water district, its successors and assigns ("GRANTEE") a perpetual non-exclusive easement and right of way to construct, enlarge, reconstruct, remove and replace, operate, inspect, maintain, repair, improve and relocate for pipelines for the transmission of water, connections, devises and appurtenances in, on, over, under, upon, along, through and across the property hereinafter described, together with reasonable right of access to and from said easement for purposes of exercising the rights granted in said easement.

Said easement shall be in, under, over, and across that certain property situated in the County of San Bernardino, State of California, described as follows:

#### (SEE EXHIBITS "A" & "B" ATTACHED HERETO AND MADE A PART HEREOF)

The foregoing easement shall include:

- (a) The temporary use of such adjacent land of Grantor as is necessary to install the facilities provided for under the term of the easement granted herein; and
- (b) The right to enter upon and pass and repass over and along said strip or strips of land, and to deposit tools, implements and other materials thereon by Grantee, its officers, agents and employees, and by persons under contract to construct said pipeline or pipelines, and their employees, whenever necessary for the purpose of exercising the rights herein granted.

Grantor retains the right to the use of the land described herein except as to any use in derogation of the easement contained herein, and specifically agrees that no trees shall be planted thereon and, no buildings or other structures of any kind will be placed, constructed, or maintained over the real property described herein. Any work by Grantor, or any one working through or under Grantor, affecting the surface or subsurface of the ground subject to this easement shall be performed only after giving written notice by certified mail, postage paid, addressed to Grantee as its business office setting forth the proposed changes in detail. Such notice is to be given to the Grantee at least thirty (30) business days prior to commencement of such work and is subject to approval by Grantee. Notwithstanding the foregoing, the surface of the ground with respect to the distance from the ground surface to the top of any pipes, as of the date of this easement, shall not be changed by any party other than Grantee, if it results in:

(a) "Cutting or removing the soil which leave less than thirty (30) inches of soil over the top of any pipe; and

(b) "Hauling" in of soil or "filling" which will leave more than ten (10) feet of soil over the top of any pipe.

It is understood that the permanent easements and the rights of way above described shall be acquired subject to the rights of the Grantor, Grantor's successors, heir and assigns, to use the surface of the real property within the boundaries of such easements and rights of way. It is understood that any use of the surface rights by Grantor, and Grantor's successors, heirs and assigns, shall be deemed a continuing permissive use allowed by Grantee, its successors, heirs and assigns, and each successor-in-interest of the Grantor, by acceptance of a conveyance of said property or interest therein admits and agrees that any such use is a continuing permissive use. It is understood that each and every right and privilege hereby granted is free and alienable.

Notwithstanding the foregoing, it is understood and agreed that this Grant of Easement shall not be construed as a Grant of fee title.

Grantee, its successors and assigns, shall restore, or cause to be restored, the surface or subsurface of the real property hereinabove described to the condition said property was in as of the time of performance of any enlargement, construction, reconstruction, removal and replacement, operation, inspection, maintenance, repair, improvement and relocation, and such restoration shall be performed with due diligence and dispatch.

IN WITNESS THEREOF, this instrument has been executed the _	day of	_, 2022.
GRANTOR(S):		
BY:		_
NAME:		

#### ALL CAPACITY ACKNOWLEDGEMENT

A notary public or other officer completing this certificate verifies only the identity of the individual who signed the document to which this certificate is attached, and not the truthfulness, accuracy, or validity of that document.

STATE OF CALIFORNIA COUNTY OF			
On	, before me,(N	Name and title of the officer)	
personally appeared me on the basis of satisfacting instrument and acknowledge and that by his/her/their signerson(s) acted, executed the	etory evidence to be the ped to me that he/she/they exgnature(s) on the instrumente instrument.  OF PERJURY under the later the later than the later thas the later than the later than the later than the later than th	person(s) whose name(s) is/are sub- xecuted the same in his/her/their aut ent the person(s), or the entity upo- aws of the State of California that the	who proved to escribed to the within chorized capacity (ies), n behalf of which the
Signature			
(SEAL)			

N

WATER EASEMENT NO. \_\_\_\_\_

#### PARCEL "A"

BEING ALL OF LOT "K" OF TRACT NO. 20363, AS RECORDED IN BOOK XXX, PAGES XX THROUGH XX INCLUSIVE OF MAPS, RECORDS OF SAN BERNARDINO COUNTY, STATE OF CALIFORNIA, LYING WITHIN SECTION 19, TOWNSHIP 1 NORTH, RANGE 5 WEST, S.B.M.

DATE

**CONTAINING 12.393 ACRES MORE OR LESS** 

**EXHIBIT "B"** ATTACHED HERETO AND MADE A PART THEREOF

ROBERT SCIPIOBLUME P.L.S. NO. 9154



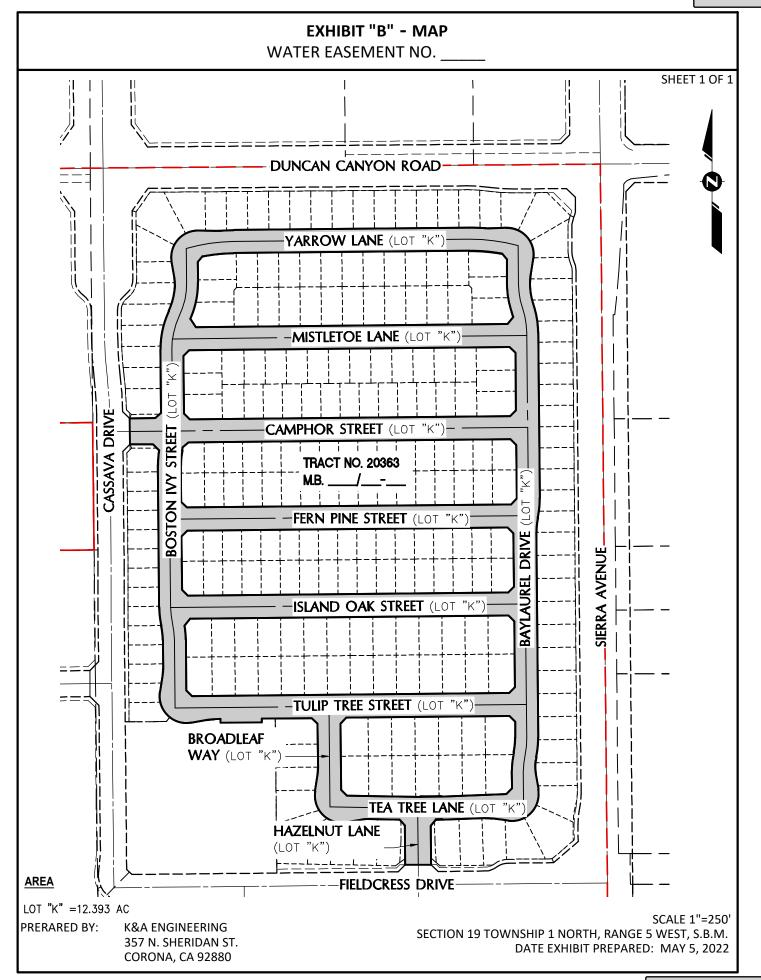
PRERARED BY: K&A ENGINEERING

357 N. SHERIDAN ST.

CORONA, CA 92880

SECTION 19 TOWNSHIP 1 NORTH, RANGE 5 WEST, S.B.M. DATE EXHIBIT PREPARED: MAY 5, 2022

1 OF 1





#### BOARD OF DIRECTORS ENGINEERING, OPERATIONS AND PLANNING COMMITTEE STAFF REPORT

DATE: July 13, 2022

TO: Engineering, Operations and Planning Committee

FROM: Van Jew, Acting General Manager

SUBJECT: CONSIDER A GRANT OF EASEMENT FROM AG EHC II (LEN) CA 2

L.P., FOR GARDENS AT THE ARBORETUM TRACT 20364.

#### **BACKGROUND:**

AG EHC II (LEN) CA 2 L.P., ("Developer") is the owner of land located north of Casa Grande Avenue, east of Cypress Avenue and west of Sierra Avenue in the City of Fontana, known as Gardens at the Arboretum, Tract 20364 ("Development") as shown in Exhibit A. In developing this land, the Developer is required to construct new 8-inch water lines within private streets to allow for new domestic, fire and irrigation connections in the tract.

#### **DISCUSSION:**

West Valley Water District ("District") is being provided a Grant of Easement for future water facility construction, inspection, maintenance, replacement, and removal activity within the Development. Attached as Exhibit B is a copy of the proposed Grant of Easement, showing the full extent of the easement and legal description.

#### **FISCAL IMPACT:**

No fiscal impact to the District.

#### STAFF RECOMMENDATION:

Staff recommends that the Committee forward a recommendation to the Board of Directors to execute the Grant of Easement from AG EHC II (LEN) CA 2 L.P., to West Valley Water District for Gardens at the Arboretum Tract 20364.

Respectfully Submitted,

# Van Jew

Van Jew, Acting General Manager

DG:ls

#### ATTACHMENT(S):

- 1. Exhibit A Aerial Map
- 2. Exhibit B Grant of Easement

## **EXHIBIT A**



Gardens at Arboretum Tract 20364 **Exhibit A** 

## **EXHIBIT B**

## RECORDING REQUESTED BY AND WHEN RECORDED RETURN TO:

WEST VALLEY WATER DISTRICT P.O. BOX 920 RIALTO, CA 92377-0920

ATTENTION: GENERAL MANAGER

THIS DOCUMENT MUST BE SIGNED IN THE PRSENCE OF NOTARY & NOTARIZED

		No Recording Fee required Pursuant to Government Code Section 27383
APN:	<u>111801106</u>	

#### **GRANT OF EASEMENT**

FOR VALUABLE CONSIDERATION, receipt of which is hereby acknowledged AG EHC II (LEN) CA 2 LP ("GRANTOR") does hereby grant to WEST VALLEY WATER DISTRICT, a county water district, its successors and assigns ("GRANTEE") a perpetual non-exclusive easement and right of way to construct, enlarge, reconstruct, remove and replace, operate, inspect, maintain, repair, improve and relocate for pipelines for the transmission of water, connections, devises and appurtenances in, on, over, under, upon, along, through and across the property hereinafter described, together with reasonable right of access to and from said easement for purposes of exercising the rights granted in said easement.

Said easement shall be in, under, over, and across that certain property situated in the County of San Bernardino, State of California, described as follows:

#### (SEE EXHIBITS "A" & "B" ATTACHED HERETO AND MADE A PART HEREOF)

The foregoing easement shall include:

- (a) The temporary use of such adjacent land of Grantor as is necessary to install the facilities provided for under the term of the easement granted herein; and
- (b) The right to enter upon and pass and repass over and along said strip or strips of land, and to deposit tools, implements and other materials thereon by Grantee, its officers, agents and employees, and by persons under contract to construct said pipeline or pipelines, and their employees, whenever necessary for the purpose of exercising the rights herein granted.

Grantor retains the right to the use of the land described herein except as to any use in derogation of the easement contained herein, and specifically agrees that no trees shall be planted thereon and, no buildings or other structures of any kind will be placed, constructed, or maintained over the real property described herein. Any work by Grantor, or any one working through or under Grantor, affecting the surface or subsurface of the ground subject to this easement shall be performed only after giving written notice by certified mail, postage paid, addressed to Grantee as its business office setting forth the proposed changes in detail. Such notice is to be given to the Grantee at least thirty (30) business days prior to commencement of such work and is subject to approval by Grantee. Notwithstanding the foregoing, the surface of the ground with respect to the distance from the ground surface to the top of any pipes, as of the date of this easement, shall not be changed by any party other than Grantee, if it results in:

(a) "Cutting or removing the soil which leave less than thirty (30) inches of soil over the top of any pipe; and

(b) "Hauling" in of soil or "filling" which will leave more than ten (10) feet of soil over the top of any pipe.

It is understood that the permanent easements and the rights of way above described shall be acquired subject to the rights of the Grantor, Grantor's successors, heir and assigns, to use the surface of the real property within the boundaries of such easements and rights of way. It is understood that any use of the surface rights by Grantor, and Grantor's successors, heirs and assigns, shall be deemed a continuing permissive use allowed by Grantee, its successors, heirs and assigns, and each successor-in-interest of the Grantor, by acceptance of a conveyance of said property or interest therein admits and agrees that any such use is a continuing permissive use. It is understood that each and every right and privilege hereby granted is free and alienable.

Notwithstanding the foregoing, it is understood and agreed that this Grant of Easement shall not be construed as a Grant of fee title.

Grantee, its successors and assigns, shall restore, or cause to be restored, the surface or subsurface of the real property hereinabove described to the condition said property was in as of the time of performance of any enlargement, construction, reconstruction, removal and replacement, operation, inspection, maintenance, repair, improvement and relocation, and such restoration shall be performed with due diligence and dispatch.

IN WITNESS THEREOF, this instrument has been executed the	day of	_, 2022.
GRANTOR(S):		
BY:		_
NAME:		

#### ALL CAPACITY ACKNOWLEDGEMENT

A notary public or other officer completing this certificate verifies only the identity of the individual who signed the document to which this certificate is attached, and not the truthfulness, accuracy, or validity of that document.

STATE OF CALIFORNIA COUNTY OF	
On , before me,	(Name and title of the officer)
	(Name and title of the officer)
instrument and acknowledged to me that he/she/the	who proved to the person(s) whose name(s) is/are subscribed to the within ey executed the same in his/her/their authorized capacity (ies), ument the person(s), or the entity upon behalf of which the
	he laws of the State of California that the foregoing paragraph
WITNESS my hand and official seal.	
Signature	

(SEAL)

WATER EASEMENT NO. \_\_\_\_\_

#### PARCEL "A"

BEING ALL OF LOT "N" OF TRACT NO. 20364, AS RECORDED IN BOOK XXX, PAGES XX THROUGH XX INCLUSIVE OF MAPS, RECORDS OF SAN BERNARDINO COUNTY, STATE OF CALIFORNIA, LYING WITHIN SECTION 19, TOWNSHIP 1 NORTH, RANGE 5 WEST, S.B.M.

DATE

**CONTAINING 3.677 ACRES MORE OR LESS** 

**EXHIBIT "B"** ATTACHED HERETO AND MADE A PART THEREOF

ROBERT SCIPIOBLUME P.L.S. NO. 9154



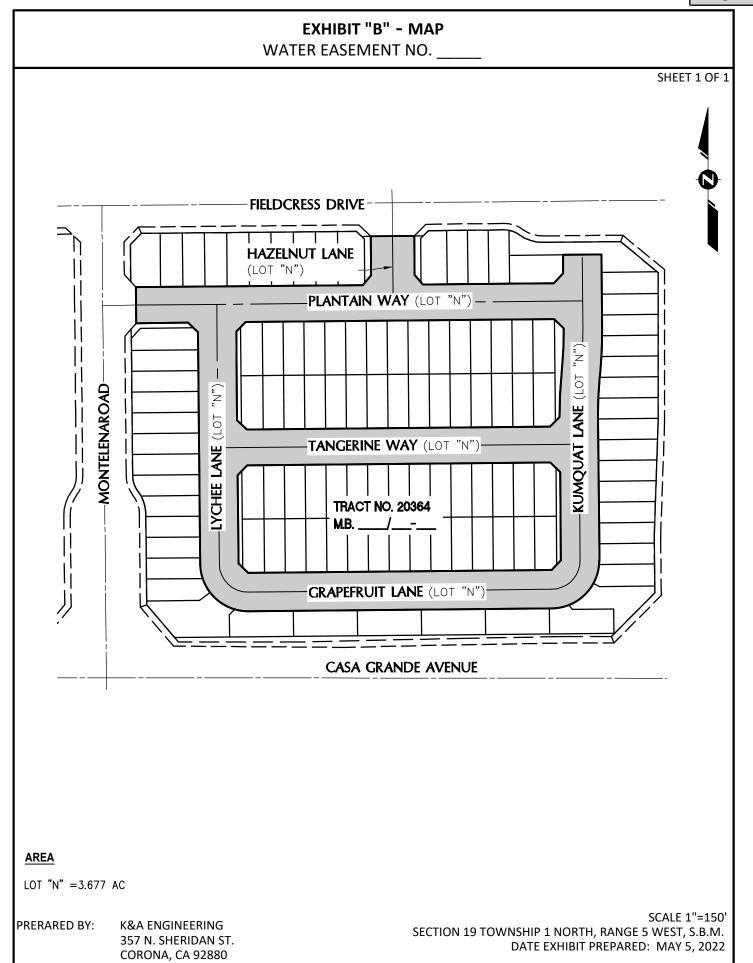
PRERARED BY: K&A ENGINEERING

357 N. SHERIDAN ST.

CORONA, CA 92880

SECTION 19 TOWNSHIP 1 NORTH, RANGE 5 WEST, S.B.M. DATE EXHIBIT PREPARED: MAY 5, 2022

1 OF 1





#### BOARD OF DIRECTORS ENGINEERING, OPERATIONS AND PLANNING COMMITTEE STAFF REPORT

DATE: July 13, 2022

TO: Engineering, Operations and Planning Committee

FROM: Van Jew, Acting General Manager

SUBJECT: CONSIDER A GRANT OF EASEMENT FROM AG ESSENTIAL

HOUSING CA 4, L.P., FOR RIVER RANCH TRACT 20204.

#### **BACKGROUND:**

AG Essential Housing CA 4, L.P., ("Developer") is the owner of land located north of Sycamore Avenue, east of Country Club Drive and west of Oakdale Avenue in the City of Rialto, known as the River Ranch Tract 20204 ("Development") as shown in Exhibit A. The West Valley Water District ("District") owns and operates several well sites, including Well 2, within the vicinity of the River Ranch development which the Developer is responsible for reconnecting into the newly constructed well supply line. In order to reconnect Well 2 into the well supply line, a portion of its piping must be constructed through a lettered lot designated as open space within a dedicated easement in order to provide water to the Zone 4 service area.

#### **DISCUSSION:**

West Valley Water District ("District") is being provided a Grant of Easement for future water facility construction, inspection, maintenance, replacement, and removal activity within the Development. Attached as Exhibit B is a copy of the proposed Grant of Easement, showing the full extent of the easement and legal description.

#### **FISCAL IMPACT:**

No fiscal impact to the District.

#### **STAFF RECOMMENDATION:**

Staff recommends that the Committee forward a recommendation to the Board of Directors to execute the Grant of Easement from AG Essential Housing CA 4, L.P., to West Valley Water District for River Ranch Tract 20204.

## Van Jew

Van Jew, Acting General Manager

DG:ls

#### ATTACHMENT(S):

- 1. Exhibit A Aerial Map
- 2. Exhibit B Grant of Easement

## **EXHIBIT A**





## **EXHIBIT B**

## RECORDING REQUESTED BY AND WHEN RECORDED RETURN TO:

WEST VALLEY WATER DISTRICT P.O. BOX 920 RIALTO, CA 92377-0920

ATTENTION: GENERAL MANAGER

THIS DOCUMENT MUST BE SIGNED IN THE PRSENCE OF NOTARY & NOTARIZED

No Recording Fee required Pursuant to Government Code Section 27383

APN: 0264-421-350000

#### **GRANT OF EASEMENT**

FOR VALUABLE CONSIDERATION, receipt of which is hereby acknowledged AG ESSENTIAL HOUSING CA 4, L.P., a Delaware limited partnership ("GRANTOR") does hereby grant to WEST VALLEY WATER DISTRICT, a county water district, its successors and assigns ("GRANTEE") a perpetual non-exclusive easement and right of way to construct, enlarge, reconstruct, remove and replace, operate, inspect, maintain, repair, improve and relocate for pipelines for the transmission of water, connections, devises and appurtenances in, on, over, under, upon, along, through and across the property hereinafter described, together with reasonable right of access to and from said easement for purposes of exercising the rights granted in said easement.

Said easement shall be in, under, over, and across that certain property situated in the County of San Bernardino, State of California, described as follows:

#### (SEE EXHIBITS "A" & "B" ATTACHED HERETO AND MADE A PART HEREOF)

The foregoing easement shall include:

- (a) The temporary use of such adjacent land of Grantor as is necessary to install the facilities provided for under the term of the easement granted herein; and
- (b) The right to enter upon and pass and repass over and along said strip or strips of land, and to deposit tools, implements and other materials thereon by Grantee, its officers, agents and employees, and by persons under contract to construct said pipeline or pipelines, and their employees, whenever necessary for the purpose of exercising the rights herein granted.

Grantor retains the right to the use of the land described herein except as to any use in derogation of the easement contained herein, and specifically agrees that no trees shall be planted thereon and, no buildings or other structures of any kind will be placed, constructed, or maintained over the real property described herein. Any work by Grantor, or any one working through or under Grantor, affecting the surface or subsurface of the ground subject to this easement shall be performed only after giving written notice by certified mail, postage paid, addressed to Grantee as its business office setting forth the proposed changes in detail. Such notice is to be given to the Grantee at least thirty (30) business days prior to commencement of such work and is subject to approval by Grantee. Notwithstanding the foregoing, the surface of the ground with respect to the distance from the ground surface to the top of any pipes, as of the date of this easement, shall not be changed by any party other than Grantee, if it results in:

(a) "Cutting or removing the soil which leave less than thirty (30) inches of soil over the top of any pipe; and

(b) "Hauling" in of soil or "filling" which will leave more than ten (10) feet of soil over the top of any pipe.

It is understood that the permanent easements and the rights of way above described shall be acquired subject to the rights of the Grantor, Grantor's successors, heir and assigns, to use the surface of the real property within the boundaries of such easements and rights of way. It is understood that any use of the surface rights by Grantor, and Grantor's successors, heirs and assigns, shall be deemed a continuing permissive use allowed by Grantee, its successors, heirs and assigns, and each successor-in-interest of the Grantor, by acceptance of a conveyance of said property or interest therein admits and agrees that any such use is a continuing permissive use. It is understood that each and every right and privilege hereby granted is free and alienable.

Notwithstanding the foregoing, it is understood and agreed that this Grant of Easement shall not be construed as a Grant of fee title.

Grantee, its successors and assigns, shall restore, or cause to be restored, the surface or subsurface of the real property hereinabove described to the condition said property was in as of the time of performance of any enlargement, construction, reconstruction, removal and replacement, operation, inspection, maintenance, repair, improvement and relocation, and such restoration shall be performed with due diligence and dispatch.

IN WITNESS THEREOF, this instrument has been executed the	day of	, 2022.
GRANTOR(S): AG ESSENTIAL HOUSING CA 4, L.P., a I	Delaware limited partne	<u>ership</u>
BY:		
NAME: Steven S. Benson		

TITLE: Manager of AGWIP Asset Management, LLC, an Arizona limited liability company, Authorized Agent of AG Essential Housing CA 4 L.P., a Delaware limited liability company.

#### ALL CAPACITY ACKNOWLEDGEMENT

A notary public or other officer completing this certificate verifies only the identity of the individual who signed the document to which this certificate is attached, and not the truthfulness, accuracy, or validity of that document.

TATE OF CALIFORNIA COUNTY OF
On, before me,, (Name and title of the officer)
(Name and title of the officer)
who proved to ne on the basis of satisfactory evidence to be the person(s) whose name(s) is/are subscribed to the within astrument and acknowledged to me that he/she/they executed the same in his/her/their authorized capacity (ies),
nd that by his/her/their signature(s) on the instrument the person(s), or the entity upon behalf of which the erson(s) acted, executed the instrument.
certify under <b>PENALTY OF PERJURY</b> under the laws of the State of California that the foregoing paragraph true and correct.
VITNESS my hand and official seal.
ignature

(SEAL)

#### EXHIBIT "A"

**LEGAL DESCRIPTION** 

THAT CERTAIN REAL PROPERTY SITUATED IN THE CITY OF RIALTO, COUNTY OF SAN BERNARDINO, STATE OF CALIFORNIA, DESCRIBED AS FOLLOWS:

BEING A PORTION OF LOT "B" OF TRACT 20092 AS SHOWN ON MAP RECORDED IN BOOK 362 OF MAPS, PAGES 21 THROUGH 41, INCLUSIVE, RECORDS OF SAID COUNTY, MORE PARTICULARLY DESCRIBED AS FOLLOWS:

BEGINNING AT THE NORTHWEST CORNER OF SAID LOT "B";

THENCE SOUTHEASTERLY ALONG THE NORTHEASTERLY LINE OF SAID LOT "B", SOUTH 73°18'45" EAST, 581.59 FEET TO THE BEGINNING OF A NON-TANGENT CURVE, CONCAVE NORTHEASTERLY, HAVING A RADIUS OF 63.00 FEET, TO WHICH A RADIAL LINE BEARS SOUTH 62°03'18" WEST;

THENCE SOUTHEASTERLY ALONG SAID CURVE, TO THE LEFT, THROUGH A CENTRAL ANGLE OF 19°18'33", AN ARC LENGTH OF 21.23 FEET;

THENCE NON-TANGENT TO SAID CURVE, SOUTH 68°38'55" WEST, 12.44 FEET;

THENCE NORTH 73°18'45" WEST, 588.91 FEET TO THE SOUTHEASTERLY RIGHT OF WAY OF ALPINE WAY, 28 FEET HALF WIDTH AS SHOWN ON SAID TRACT 20092;

THENCE NORTHEASTERLY ALONG SAID RIGHT OF WAY, NORTH 16°35′10" EAST, 20.00 FEET TO THE **POINT OF BEGINNING**.

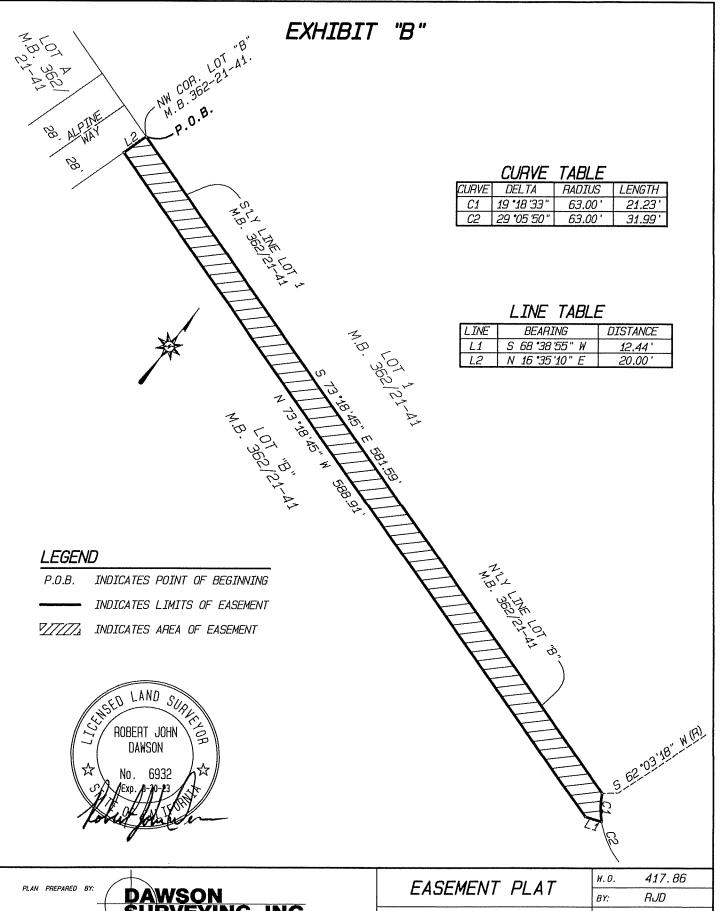
CONTAINS 0.27 AC., 11819 S.F., MORE OR LESS.

AS SHOWN ON EXHIBIT "B" ATTACHED HERETO AND INCORPORATED HEREIN BY REFERENCE.

PREPARED BY ME OR UNDER MY SUPERVISION

ROBERT JOHN DAWSON, PLS

DATE



#### **SURVEYING, INC.** LAND SURVEYORS

575 E. CARREON DR COLTON, CA 92324 PHONE: 909-430-0016 EMAIL: ROBERTD@DSILS.COM BEING A PORTION OF LOT "B" TRACT 20092 M.B. 362/21-41 RECORDS OF SAN BERNARDINO COUNTY

W. O.	417.86		
ВҮ:	RJD		
DATE:	4/29/22		
SCALE:	1" = 70'		

PAGE:

Packet Pg. 110

DAWSON SURVEYING, INC 575 E. CARREON DR. COLTON, CA 92324 909-430-0016 Friday, April 29, 2022 7:35:33 AM

PROJECT: -On Call Services Rialto\417.86-07 All Easements\Esmt K\Easement K.pro

```
WVWD Easement K
Pt# Description Bearing Distance
                                                     Northing Easting
                       Curve Data
   11
                                                    82160.3320 120996.4300
                 S73ø18'45"E 581.59 ft
               81993.3275 121553.5264
S37ø35'58"E Chord Dist. 21.13 ft
RAD. BRG. N62ø03'19"E
   12
Chord Brg. $37ø35'58 E Chord RAD. BRG. N62ø03'18"E
R= 63.00ft D= 19ø18'33" Left L= 21.23ft T= 10.72ft
             RAD. BRG. S42ø44'45"W
   13
                                                   81976.5863 121566.4186
                   S68ø38'55"W 12.44 ft
   14
                                                   81972.0571 121554.8324
                  N73ø18'45"W 588.91 ft
   10
                                           · 82141.1635 120990.7243
                  N16ø35'10"E 20.00 ft
                                             82160.3313 120996.4334
Closing latitude = -0.00066
Closing departure = 0.00343
Closing bearing = N79ø06'55"W
Closing distance = 0.00349
Total traverse length = 1224.07 (1224.18)
Total error of closure = 1/350916
Error of closure in latitute = 1/1858345
Error of closure in departure = 1/357345
Area
                                    = 11818.64  sq ft.
Area
                                    = 0.27 AC..
```



#### BOARD OF DIRECTORS ENGINEERING, OPERATIONS AND PLANNING COMMITTEE STAFF REPORT

DATE: July 13, 2022

TO: Engineering, Operations and Planning Committee

FROM: Van Jew, Acting General Manager

SUBJECT: CONSIDER EASEMENT RECORDATION OF PARCEL MAP NO. 20530

FROM THE CITY OF FONTANA TO WEST VALLEY WATER DISTRICT

#### **BACKGROUND:**

On August 5, 2021, the West Valley Water District ("District") Board of Directors approved the Purchase and Sale Agreement and Joint Escrow Instructions for a property located west of Citrus Avenue and north of Knox Avenue in the City of Fontana on Parcel Map No. 20530, Parcel 2, for a well site location. The City of Fontana ("Owner") is the owner of Parcel 1, adjacent to Parcel 2, as shown on Exhibit A.

#### **DISCUSSION:**

West Valley Water District ("District") will need road access to Parcel 2 and is obtaining an easement from the Owner of Parcel 1, for ingress and egress. Attached as Exhibit B is a copy of the Parcel Map No. 20530, showing the full extent of the easement.

#### **FISCAL IMPACT:**

No fiscal impact.

#### **STAFF RECOMMENDATION:**

Staff recommends that the Committee forward a recommendation to the Board of Directors to authorize the Easement Recordation of Parcel Map No. 20530 from the City of Fontana to the District.

Respectfully Submitted,

# Van Jew

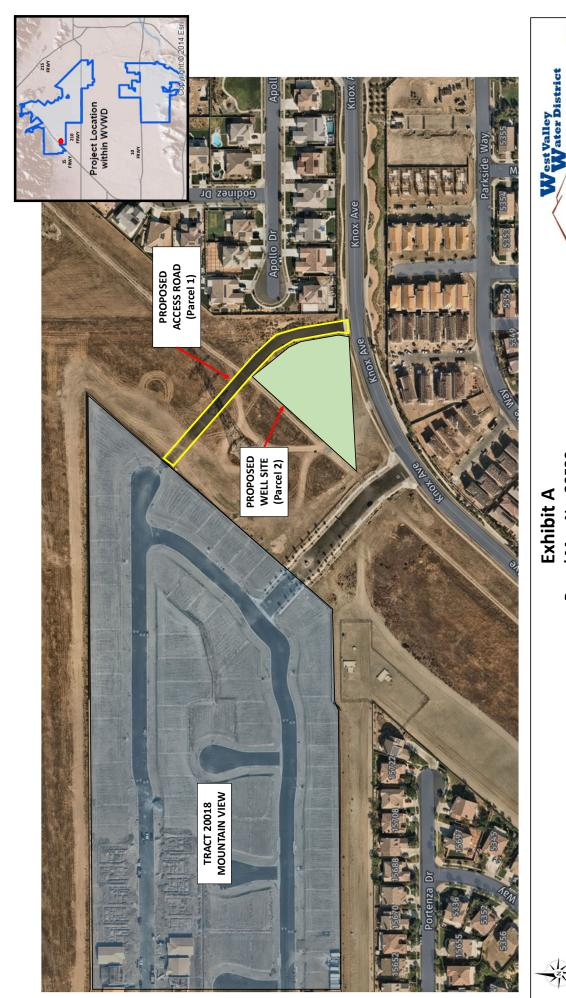
Van Jew, Acting General Manager

BP:ls

#### ATTACHMENT(S):

- 1. Exhibit A Aerial View
- 2. Exhibit B Parcel Map No. 20530

### **EXHIBIT A**





Parcel Map No. 20530

### **EXHIBIT B**

3 PARCELS .23 ACRES GROSS AND NET

OWNER'S STATEMENT:

MADOLE AND ASSOCIATES, INC.

WE HEREN STATE THAT WE ARE ALL AND THE ONLY PARTIES HAWNG ANY RECORD TITLE INTEREST IN THE LAND SUBDINADED, SAONN ON THE ANNEXED MAP AND WE HEREN CONCENT TO THE PREPARATION AND RECORDATION OF THIS PARCEL MAP.

WE HEREBY RESERVE, ACROSS PARCEL 1, A VEHICULAR ACCESS EASEMENT FOR PARCELS 2 AND 3, FROM PARRY PEAK DRIVE TO THE SOUTHERN BOUNDARY OF THIS MAP. WE HEREBY DEDICATE TO WEST VALLEY WATER DISTRICT AN EASEMENT FOR INGRESS/EGRESS OVER PARCEL 1, AS SHOWN ON THIS FINAL MAP.

£	PRINT NAME
	AUTHORIZED AGENT

THE CITY OF FONTANA, A MUNICIPAL CORPORATION

1

BY: LEWIS MANAGEMENT CORP, A CALIFORNIA CORPORATION - ITS SOLE MANAGER FONTANA 37, LLC, A DELAWARE LIMITED LIABILITY COMPANY.

PRINT

TILE:

	PRINT NAME		PRINT
B.		TILLE	
	AGENT		

AUTHORIZED

DATED:

# NOTARY ACKNOWLEDGMENT:

A NOTARY PUBLIC, A NOTAY PUBLIC OR OTHER OFFICER COMPLETING THIS CERTIFICATE VERFIES ONLY THE IDENTITY OF THE INDIVIDUAL WARDING WARDING YOUR THE TRUTHCHAESS, ACCURACY, OR WARDIN OF THE TRUTHCHAESS, ACCURACY, OR WARDIN OF THE TRUTHCHAESS, ACCURACY, OR WARDIN OF THE TRUTHCHAESS, ACCURACY, OR WARDING THE TRUTHCHAESS (NAME AND TITLE OF THE OFFICER) BEFORE ME, (DATE) COUNTY OF STATE OF

THE PROPERTY OF LECK THE LESS OF STREAMENT REPORTS, OF THE RESERVENCY WHICH SAME(S), SHEW SIGNEDED TO THE WHITH INSTRUCTION OF A DATABLE AND ALM THE PART HIS DATABLE AND ALM THE PART HIS SHEMENT THE WHICH THE PART HIS DATABLE AND THE THE PART HIS SHEW IN THE PART HIS DATABLE AND THE THE PART HIS DATABLE AND THE PART HIS (NAME OF PERSON SIGNING)

PERSONALLY APPEARED

CERTRY UNDER PENALTY OF PERJURY UNDER THE LAWS OF THE STATE OF CALIFORNIA THAT THE FOREGOING PARAGRAPH IS TRUE AND CORRECT. WITNESS MY HAND AND OFFICIAL SEAL.

			ö	- BUSINESS:	
SIGNATURE	PRINT :	COMMISSION No:	COMMISSION EXPIRE	PRINCIPAL PLACE OF BUSINESS:	

# NOTARY ACKNOWLEDGMENT:

A NOTARY PUBLIC, (NAME AND TITLE OF THE OFFICER) (NAME OF PERSON SIGNING) BEFORE ME, (DATE) PERSONALLY APPEARED COUNTY OF ᇹ

CERTIFY UNIZER PENALTY OF PERJURY UNDER THE LAWS OF THE STATE OF CALIFORNIA THAT THE FOREGOING PARAGRAPH IS TRUE. AND CORRECT. who Product Due for the Bassos of Stressforter Orders for the Freshowsty where where I stressesses the wine the wines with stresser and accordances to the first of Freshowster Stresses of the Stresses of th

WITNESS MY HAND AND OFFICIAL SEAL.

	ı		1		
				ä	
			ė.	PRINCIPAL PLACE OF BUSINESS:	
بي		COMMISSION No.:	ON FXPIRE	L PLACE 0	
SIGNATURE	PRINT :	COMMISS	COMMISS	PRINCIPA	

# 2053(

SHEET 1 OF 2 SHEETS

IN THE CITY OF FONTANA, COUNTY OF SAN BERNARDINO, STATE OF CALIFORNIA BEING A SUBDIVISION OF ALL OF LUS? "C" "", "AND REMANDER LOT OF ITRACT MAP NO. 20018. AS PER MAP FILED IN BOOK 357, PAGES 85 THROUGH 90, INCLUSIVE OF MAP, IN THE OFFICE OF THE COUNTY RECORDER OF SAID COUNTY.

# FEBRUARY 2022

THIS MAP WESPRED BY WE OR UNDER MY DRECTION AND BUSED UPON A FELD SURPEY IN CONFIGNANCE WITH THE REQUESTED FOR FORMAN 37, LLC. I HER ERDENSTED FOR FORMAN 37, LLC. I HEREBY STITE THAT IT, HE MUNIMENTS ARE OF HE CHARALIES AND OCCUPT THE POSITIONS INDICATED OF HAM HERY MILL BE STIP MUSE POSITIONS INFORMED OF HAM HERY MILL BE STIP MUSE POSITIONS AND MILL BY STIP MUSE POSITION OF DARKET, OR WELL BY STIP MUSE POSITION TO BUBBLE HE SURPEY TO BE RETRACED. SURVEYOR'S STATEMENT:

MITHIN ONE IDEA OF MAY RECOMBATION, AND THAT THE MON	Ny 39
⊑	*/
<u> </u>	
Š	2022
	ANTHONY HARO P.L.S. 7635 REGISTRATION EXPIRES 12/31/2022
į.	RES 1
	S -
ETR E	NY HA IRATION
5 N	ANTHO
NE T	ä

DATED:

DATED:

# ), 7635 <sup>O</sup>

# CITY ENGINEER'S STATEMENT:

I HEREBY STATE THAT I HAVE EXAMINED THE ANNEXED MAP AND THAT ALL OF THE FROMSIONS OF THE SUBMOVING MAP ACT AND MERCLES. I THEMSER SE, GODG OF THE CITY OF FONTIANA HAVE BEEN GOODE GOVENELD WITH AND I.M. SATISTED THAT THIS MAP IS TECHNOLALY CORRECT.

1	201102 1000 1000 1000 1000 1000 1000 10
YY: RICARDO SANDOVAL, P.L.S. 7407 LICENGE EXPIRES 12/31/2023 CITY ENGINEER	CORP STATE OF THE

# WEST VALLEY WATER DISTRICT'S CERTIFICATE OF ACCEPTANCE:

EXCENSIVE OF THE BOARD OF DIRECTORS OF WEST WALTS WATER VESTROT DO MERCEY CERTOY THAT THE WITERSTS IN REAL PROFERTY CONNECTED OF DISELOCATION OF THIS SUBDIVISION MAP ARE HEREBY ACCEPTED OF THE UNDERSIANCED PRESENCE ON BEHALF OF THE DOARD OF DIRECTOR'S OF WEST WALLY WAILEY WAIRE DISTRICT.

SECRETARY OF WEST VALLEY WATER DISTRICT AND BOARD OF THE DIRECTOR'S THEREOF

# NOTARY ACKNOWLEDGMENT:

A NOTARY PUBLIC OR OTHER OFFERE COMPLETING THIS CERTIFICATE VERFIES ONLY THE IDENTITY OF THE INDIVIDUAL WHO SHEED THE DOLUMENT OF WHICH THIS CERTIFICATE IS ATTICHED, AND NOT THE TRUTHELLINESS, ACCURBACY, OR WALDITY OF THE TOWNER.

~~i		H
		BEFORE ME,
ь	COUNTY OF	
STATE OF	NOO	8

A NOTIVE PIBLE, FERMANIL PREPER OF THE PERCONS) WHOSE VALIG'S SPACED. WAS OPENED TO ME OF THE BOSS OF STRANSFLORD FORENCE OF DEFINE PERCONSO WHOSE VALUES OF THE PERCONSO TO THE WINNE WISRIAGON AND ADMINISTRATION OF THE SHE WINNESS TO THE WINNESS AND THAT NOTIVE SHE WINNESS OF THE SHE WINNESS OF THE SHE WINNESS OF THE SHE WINNESS AND THAT PERCONSO THE WINNESS OF THE SHE WINNESS AND THAT DESCRIPE OF WHICH THE PERSONSO WE HE DITITY UPON BEHAL OF WHICH THE PERSONSO WE HE DITITY UPON BEHAL OF WHICH THE PERSONSO THE WINNESS OF THE SHE WINNESS OF

I CERTIFY UNDER PENALTY OF PERJURY UNDER THE LAWS OF THE STATE OF CALFORNIA THAT THE FOREGOING PARAGRAPH IS TRUE AND CORRECT.

WITNESS MY HAND:		
WITNESS MY HAND:		PTETE
WITNESS MY HAND:		1
WITNESS MY HAND:		5
WITNESS MY HAND:		1
WITNESS MY HA	ä	1
WITNESS MY	£	١
WILNESS	₹	2
	WITNESS	MATOR

MY PRINCIPAL PLACE OF BUSINESS IS IN	MY COMMISSION EXPIRES:
N Z	33

(PRINT NAME)

AUDITOR—CONTROLLER/TREASURER/TAX COLLECTOR'S CERTIFICATE:
I - I FIERDY GENERAL ACCORDING THE RECORDS OF THIS OFFICE, AS OFT BO DET, BINGE REC NO LIBIS
AGAINST THE ERIL PROPERTY SHOWN UPON THIS MAP FOR UPOND STATE COUNT, MANICHAL, OR LOCAL TAKES
SPECIAL ASSESSMENTS COLLICTED AS TAKES, EXCEPT TAKES OF SPECIAL ASSESSMENTS NOT VET PAYMEL
FINANCIAL OF S.

BY:	ENSEN MASON, AUDITOR-CONTROLLER/TREASURER/TA	COUNTY OF SAN BERNARDINO, CALIFORNIA	BY: DEPUTY
	-		_

# BOARD OF SUPERVISOR'S CERTIFICATE:

I HERBRY CREIN? THAT A BOND IN THE SUM OF \$\$.

HE BOND OF SUPERVISORS OF THE COUNTY OF SWI BERNARDING, STATE OF CHALFORNY, CONDINIONED UPON HE POWNER! OF ALL TAKES, STATE, COUNTY UNINTRY, OR LOCAL, AND ALL SPECIAL SESSESSIARIS, COLLECTED AS TAKES, MICH AT THE UP OF THAN OF THE ANADER OF THE MACHONIN RECORDER AS L. IN ACCESSIARIS, COLLECTED AS THE SUBPONDER HER COUNTY RECORDER AS L. IN ACCESSIARIS, COLLECTED AS THE SUBPONDER HER COUNTY RECORDER AS L. IN ACCESSIARIS, AND SATE AND THAT THE SUBPONDER HER TILD WITH AEA CERTIFICATE OF THE MOONT OF SUD TAKES AND SPECIAL ASSESSMENTS, AND SATE OF THE COUNTY ASSESSMENTS, AND SATE OF THE MOONT OF SUD TAKES AND SPECIAL ASSESSMENTS, AND SATE OF THE MOONT OF SUD TAKES AND SPECIAL ASSESSMENTS, AND SATE OF THE MOONT OF SUD TAKES AND SPECIAL ASSESSMENTS, AND SATE OF THE MOONT OF SUD TAKES AND SPECIAL ASSESSMENTS, AND SATE OF THE MOONT OF SUD TAKES AND SPECIAL ASSESSMENTS, AND SATE OF THE MOONT OF SUD TAKES AND SPECIAL ASSESSMENTS, AND SATE OF THE MOONT OF SUD TAKES AND SPECIAL ASSESSMENTS, AND SATE OF THE MOONT OF SUD TAKES AND SPECIAL ASSESSMENTS, AND SATE OF THE MOONT OF SUD TAKES AND SPECIAL ASSESSMENTS, AND SATE OF THE MOONT OF SUD TAKES AND SPECIAL ASSESSMENTS, AND SATE OF THE MOONT OF SUD TAKES AND SPECIAL ASSESSMENTS, AND SATE OF THE MOONT OF SUD TAKES AND SPECIAL ASSESSMENTS, AND SATE OF THE MOONT OF SUD TAKES AND SPECIAL ASSESSMENTS, AND SATE OF THE MOONT OF SUD TAKES AND SPECIAL ASSESSMENTS, AND SPECIAL ASSESSMENTS.

LYNNA MONELL, CLERK OF THE BOARD OF SUREFWISORS OF THE COUNTY OF SAN DEPARABING	
ä	

# SIGNATURE OMISSIONS:

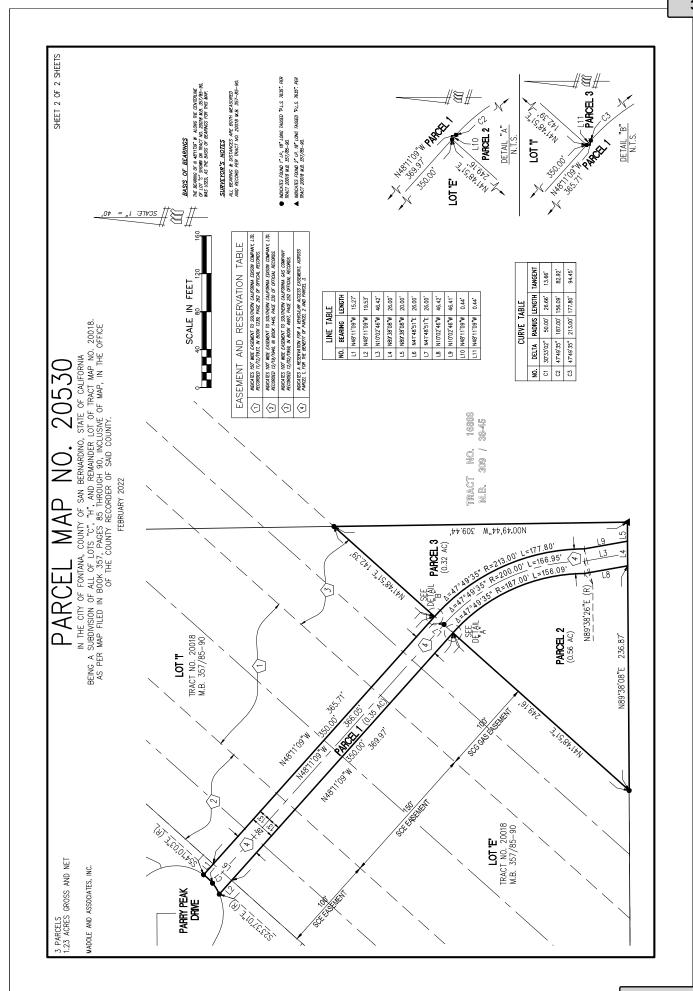
PURSUANT TO THE PROVISIONS OF SECTION 66436 OF THE SUBDIVISION MAP ACT, THE FOLLOWING SIGNATURES HAVE BEEN OMITTED:

- D.G. SCOFIELD, HOLDER OF AN EASEMENT FOR PIPELINE FOR THE CONVEYANCE OF WATER AND MODERNIAL PURPOSES, RECORDED JULY 30, 1888 IN BOOK 80, PAGE 286, OF DEEDS. (BLANKET IN NATURE).
- L.H. AKARS, HOLDER OF AN EASEMENT FOR PIPELINE AND INCIDENTAL PURPOSES, RECORDED IN BOOK "B", PAGE 453, OF WATER RECORDS. (BLANKET IN NATURE).
- SOUTHERN CALFORNIA EDISON COMPANY, LTD., A CORPORATION, HOLDER OF AN EASEMENT FOR PROBLE CHILIFES AND INCIDENTAL PURPOSES, RECORDED NOVEMBER 12, 1937 IN BOOK 1239, PAGE 282, GFRICHAR RECORDED.
- SOUTHERN CALIFORNIA EDISON COMPANY, LTD. A CORPORATION, HOLDER OF AN EASEMENT FOR POBLE (UILLIES AND INCIDENTAL PURPOSES, RECORDED DECEMBER 19, 1940 IN BODK 1445, PAGE 330, OFFICIAL RECORDS.
  - SOUTHERN CALFORNIA GAS COMPANY AND SOUTHERN COUNTIES GAS COMPANY, HOLDER OF AN EASEMENT FOR POLICY LOTILITIES AND INDIRENTLE PURPOSES, RECORDED DECEMBER 02, 1959, IN BOOK 4591, NAT. 252, OFFICIAL RECORDS. SOUTHERN CALIFORNIA GAS COMPANY HOLDER OF AN EASEMENT FOR PUBLIC UTILITIES AND MIDIODINAL PURPOSES RECORDED APRIL 25, 2006 AS INSTRUMENT NO. 2006–0279353, OFFICIAL RECORDS. (NOT PLOTTABLE)

SAN BERNARDINO COUNTY RECORDER'S CERTIFICATE:

THIS MAP HAS BEEN FILED UNDER DOCUMENT NO.	FILED THIS DAY OF, 20, ATM.	IN BOOK OF , AT PAGE(S)	AT THE REQUEST OF	FEE IN THE AMOUNT OF \$	BOB DUTTON	ASSESSOR-RECORDER-COUNTY CLERK	COUNTY OF SAN BERNARDINO	Ġ
¥.	FILED	N BO	AT THE	FEE	B0B D	ASSES	COUNT	SICNED

DEPUTY RECORDER





#### BOARD OF DIRECTORS ENGINEERING, OPERATIONS AND PLANNING COMMITTEE STAFF REPORT

DATE: July 13, 2022

TO: Engineering, Operations and Planning Committee

FROM: Van Jew, Acting General Manager

SUBJECT: CONSIDER A REIMBURSEMENT AGREEMENT WITH UNION

PACIFIC RAILROAD COMPANY.

#### **BACKGROUND:**

Union Pacific Railroad Company, ("UPRRC") is the owner of land located east of Tamarind Avenue, and north of Slover Avenue in the City of Fontana, as shown in Exhibit A. UPRRC is in the process of developing this lot in order to expand its parking facilities and improve freight operations at the site. In developing this land, UPRRC has requested that West Valley Water District ("District") adjust a fire hydrant to the finished grade of the new parking lot and abandon an existing meter and service which will no longer be utilized.

#### **DISCUSSION:**

The District has prepared a Statement of Cost for the services related to the hydrant upgrade and service abandonment, which must be paid prior to construction. Before UPRRC can issue payment on the Statement of Cost, UPRRC has requested that the District enter into a Reimbursement Agreement for the anticipated work. Attached as Exhibit B is a copy of the Reimbursement Agreement, which has been reviewed by District's legal counsel.

#### **FISCAL IMPACT:**

The District will receive \$16,846.61 for the equipment, parts, material, labor and administrative overhead related to the scope of work detailed in the Reimbursement Agreement.

#### **STAFF RECOMMENDATION:**

Staff recommends that the Committee forward a recommendation to the Board of Directors to execute the Reimbursement Agreement between Union Pacific Railroad Company and West Valley Water District.

Respectfully Submitted,

# Van Jew

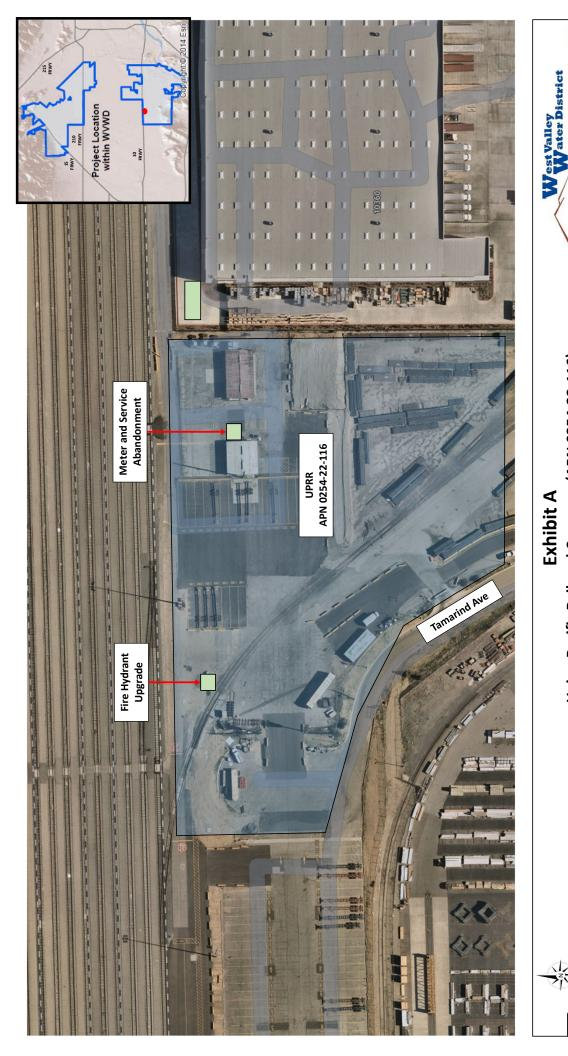
Van Jew, Acting General Manager

DG:ls

#### **ATTACHMENT(S)**:

- 1. Exhibit A Aerial Map
- 2. Exhibit B Reimbursement Agreement

### **EXHIBIT A**









### **EXHIBIT B**

#### REIMBURSEMENT AGREEMENT

THIS REIMBURSEMENT AGREEMENT (herein "Agreement") is made and entered into and effective this \_\_\_\_\_ day of \_\_\_\_\_, 2022, by and between **WEST VALLEY WATER DISTRICT**, a county water district formed under the laws of the State of California (herein the "Utility"), having a mailing address at 855 W Base Line Rd, Rialto, CA 92376, and **UNION PACIFIC RAILROAD COMPANY**, a Delaware corporation (herein "UPRR"), having a mailing address at 1400 Douglas Street, STOP 1690, Omaha, Nebraska 68179-1690.

#### WITNESSETH:

WHEREAS, UPRR contemplates the installation of additional pavement and traffic lanes above, near and/or crossing the Utility's fire water service and domestic water service line ("Facilities") situated near Colton, CA at or near railroad Milepost 533.07 on the Alhambra Subdivision;

WHEREAS, UPRR's contemplated construction/reconstruction/crossing requires the upgrading of one fire hydrant and the abandonment of a single water service on the Utility's Facilities;

WHEREAS, UPRR has requested the Utility to raise and upgrade this hydrant and abandon the water service, subject to reimbursement of actual direct costs by UPRR; and

WHEREAS, the Utility, under the terms hereinafter stated, is willing to undertake such adjustment of its Facility (herein the "Project").

NOW THEREFORE, in consideration of the promises and mutual covenants herein contained, the Utility hereby agrees to undertake the Project in accordance with the attached **Exhibit "A"**, subject to the following terms and provisions:

- 1. The parties agree that Exhibit "A" attached hereto and made a part hereof, represents the scope of work for the Project.
- 2. UPRR may, at its own expense, inspect construction performed by the Utility on the Project, and shall have the right to halt any construction not being done in accordance with Exhibit A.
- 3. UPRR agrees to reimburse Utility for all actual direct costs incurred by Utility for the Project.
- 4. The total cost of the Project is estimated to be **SIXTEEN THOUSAND EIGHT HUNDRED FOURTY-SIX AND 61/100 DOLLARS** (\$16,846.61), as detailed in Exhibit "B" attached hereto and hereby made a part hereof. Utility agrees to provide written notice to UPRR when the Utility becomes aware that actual direct costs will exceed the estimate by more than ten percent (10%).
- 5. "Actual Direct Costs" are defined as labor, materials, transportation, insurance, and overhead charges properly allocable to the Project, supervision, surveys, permits, rental of tools, equipment and machinery employed on the Project. Actual Direct Costs shall not include any profit to the Utility or internal operating expenses. UPRR shall reimburse the Utility for the Actual Direct Cost upon receipt of invoices supported by

such evidence of payment made by the Utility as may be reasonably required by UPRR. UPRR shall reimburse the Utility on a lump sum basis prior to the Utility beginning work on the project.

- 6. The Utility shall make diligent efforts to complete the Project on or before September 15, 2022.
- 7. This Agreement is the only understanding by and between the Utility and UPRR pertaining to the Project and stands independent of any other agreements between the parties and/or their affiliates.
- 8. The terms of this Agreement shall be binding upon and inure to the benefit of the parties hereto and their successors and assigns.
- 9. Each party warrants that it has the full right and authority to enter into this Agreement. All necessary approvals and authority to enter into this Agreement have been obtained and the person executing this Agreement on behalf of each party has the express authority to do so and in so doing, to bind such party hereto.

IN WITNESS WHEREOF, the parties have executed this Agreement as of the day and year first above written.

UPRR:	The Utility:
UNION PACIFIC RAILROAD COMPANY	WEST VALLEY WATER DISTRICT
By:	By:
Name:	Name:
Title:	Title:

#### **EXHIBIT "A"**

#### Scope of Work

Scope of Work to be performed:

Raise and upgrade one (1) fire hydrant to current District standards and abandon a single meter and service

#### Contacts List:

UPRR Stan Dulinski Union Pacific Railroad Company Phone: (402) 544-0353 Email: sjdulins@up.com

Utility West Valley Water District Daniel Guerra

Phone: (909) 644-0001

#### **EXHIBIT "B"**

#### **Cost Estimate**

See Attached Statement of Cost

#### WEST VALLEY WATER DISTRICT 855 W. BASELINE P.O. BOX 920 RIALTO, CALIFORNIA 92377 PHONE NO. (909) 875-1804 FAX NO. (909) 875-1361

#### STATEMENT OF COST

Г		]	DATE: 06/14/22
	Mr. Stan Dulinski		
	Union Pacific Railroad Company		P21007
	1400 Douglas Street – STOP 1690		
	Omaha, NE 68179		
	·	1	
_		-	

The cost to upgrade one (1) fire hydrant to District standards and service abandonment on Slover & Tamarind for the UPRR West Colton IMF Expansion Phase 1 project is as follows:

Equipment		\$4,530.50*
Labor		5,435.91*
	Sub-Total	\$14,038.84
AD - *20% Overhead		2,807.77
	Total	\$16,846.61

If you have any questions regarding this invoice, please contact Angela Navarro, the District's Engineering Development Coordinator.

**West Valley Water District** 

Bertha Perez, P.E. Senior Engineer

Buthe Peren



#### BOARD OF DIRECTORS ENGINEERING, OPERATIONS AND PLANNING COMMITTEE STAFF REPORT

DATE: July 13, 2022

TO: Engineering, Operations and Planning Committee

FROM: Van Jew, Acting General Manager

SUBJECT: CONSTRUCTION WATER FEE ADEQUACY

#### **DISCUSSION:**

West Valley Water District ("District") has seen an increase in construction water usage for new development with the temporary use of fire hydrant meters. The District's consumption water rate for a fire hydrant meter is \$2.76/100 cf. The District would like to determine if the imposed fees for the cost of service is adequate. On June 21, 2022, quotes were requested from four (4) firms to prepare a technical memorandum to determine the cost of service per Proposition 26 Guide for Special Districts. The selected firm will evaluate the current commodity fees and provide recommendations. The District received proposals from two (2) consulting firms; FG Solutions with a fee of \$20,850.00 and Robert D. Niehaus, Inc. ("RDN") with a fee of \$13,900. Based on the proposals, District staff recommends RDN to complete the technical memorandum. Attached as Exhibit A is the proposal received from RDN.

#### **FISCAL IMPACT:**

The cost to complete the study was included in the Fiscal Year 2022-2023 Engineering Department budget with an available budget of \$20,000.00. The cost to perform the technical memorandum by RDN is \$13,900.00.

#### **STAFF RECOMMENDATION:**

Staff recommends that the Committee forward a recommendation to the Board of Directors to authorize RDN to complete the technical memorandum.

Respectfully Submitted,

# Van Jew

Van Jew, Acting General Manager

BP:ls

#### ATTACHMENT(S):

1. Exhibit A - RDN Proposal

### **EXHIBIT A**



# **West Valley Water District**

**Construction Water Rate Study** 

Robert D. Niehaus, Inc. | June 22, 2022 Jack Lyon | 805-618-1356 | Jack@rdniehaus.com 140 East Carrillo Street, Santa Barbara, CA 93101 This Page Intentionally Left Blank

June 22, 2022

Linda Jadeski Engineering Services Manager West Valley Water District 855 W Baseline Road Rialto, CA 92376 Anthony Elowsky, M.A., Financial Analyst Robert D. Niehaus, Inc. 140 E Carrillo Street Santa Barbara, CA 93101-2111

Phone: (805) 617-4178

Email: Anthony@RDNiehaus.com

Subject: Proposal for West Valley Water District 2022 Construction Rate Memo

Dear Ms. Jadeski,

Robert D. Niehaus, Inc. (RDN) is pleased to submit our proposal to prepare a Construction Rate Memo (Memo) for the West Valley Water District (District). We are a boutique economic and financial consulting firm providing rate-and fee-setting consulting services to California water utilities. RDN staff have completed over 700 projects with economic, financial, and market analysis experience across California and worldwide since the firm's founding in 1983, including the District's Development Impact Fee Study in 2021. Our project team has decades of combined public-sector consulting experience. We are committed to providing the highest quality analysis for our clients.

We understand that the District is seeking a comprehensive review of its construction water rates to ensure sufficient revenues are collected and that they are cost based in accordance with Proposition 26. The following proposal summarizes our qualifications for helping the District achieve its goals for this study, which include:

- Reviewing District costs: RDN will leverage our economic expertise to evaluate the costs associated with construction water. This analysis will be incorporated into our rate design to optimize revenues.
- Recommending rate and revenue adjustments: We will review the District's existing construction rates and evaluate their effectiveness under the current District's financial condition. We will evaluate rate alternatives and recommend rates that equitably cover District costs of providing service.
- **Delivering Executive Memo:** RDN will deliver draft and final executive reports that describe the rate study process in sufficient detail to meet Proposition 26 and all other legal requirements.

Please coordinate with Jack Lyon, Director of Business Development, (805) 618-1356, Jack@RDNiehaus.com, if you would like to discuss our proposal, which is valid for 60 days. We look forward to a successful, collaborative, and productive partnership.

Respectfully submitted,

Robert D. Niehaus, Ph.D.

Robert D. Niehaus, Ph.D. Managing Director, Principal Economist Onthony Elowsky Anthony Elowsky, M.A.

Project Manager, Financial Analyst

### **COMPANY QUALIFICATIONS**

#### FIRM OVERVIEW

RDN is a professional economic and financial consulting firm with offices in Santa Barbara, which delivers solutions to California utilities, State/Local entities, and federal agencies. RDN has provided consulting services for water, sewer, stormwater, housing, and energy projects throughout California and worldwide since the firm's founding in 1983. Our staff has completed over 700 projects with economic, financial, and market analysis experience. Our

#### **RDN BY THE NUMBERS**

- \$4M Annual Revenue/24 Employees
- > 700+ Projects Accomplished Worldwide
- > 100+ Years of Project Team Experience
- 48 States Served
- > 38 Years Consulting for Utility Systems

proposed Project Team has decades of experience in water and sewer rate analyses, development impact fees, data management, public relations support, and econometric modeling and forecasting of demand.

RDN has experience providing water rate- and fee-setting services throughout California, including working with the District to complete a Development Impact Fee Study in 2021. Table 1 presents a selection of our proposed project team's recent experience.

Table 1. RDN Relevant Recent Projects


Agency	Project		
City of Greenfield	Water and Wastewater Rate Study (ongoing)		
City of Alhambra	Water Rate Study (ongoing)		
Moulton Niguel Water District	Water, Wastewater, Recycled Water Cost of Service Peer Review (Ongoing)		
California City	Water, Wastewater, Recycled Water Rate Study (ongoing)		
Santa Clarita Valley Water	Ratepayer's Advocate for Water, Recycled Water, Wholesale Rates (ongoing)		
California City	Water and Wastewater Capacity Fees (ongoing)		
Lake Arrowhead CSD	Water and Wastewater Rate Study (2022)		
Napa County (LBRID/NBRID)	Water and Wastewater Rate Studies (2020); Post-Fire Review (2021)		
Mid-Peninsula Water District	Capacity Fee Study (2021)		
West Valley Water District	Development Impact Fee Study (2021)		
Rosamond CSD	Water and Wastewater Rate Study (2021)		
Ventura River Water District	Water Rate Study (2018); Rate Analysis Update (2021)		
Rand CWD	Water Rate Study (2021)		
Center Water Company	Water Rate Study (2021)		
Quartz Hill Water District	Water Rate Study (2020)		
Hi-Desert MWC	Water Rate Study (2020)		
Palmdale Water District	Water Rate Study (2019)		
Apple Valley Heights CWD	Water Rate Study (2018)		

CSD - Community Services District; CWD - County Water District; MWC - Mutual Water Company


#### **TEAM QUALIFICATIONS**

RDN's proposed project team is led by our principal economist, Dr. Robert Niehaus, and project manager, Anthony Elowsky. Mr. Elowsky will serve as the District's primary point of contact and lead the conduct of data collection, analysis, rate-setting, and memo drafting. Brief resumes for all team members are provided on the following pages. We affirm that our proposed project team has adequate availability to meet project objectives. Our proposed project team will not change without prior approval from the District.

Figure 2. Team RDN Project Organization, Key Personnel



## Robert D. Niehaus, Ph.D. PROJECT DIRECTOR, PRINCIPAL ECONOMIST



#### Project Role and Responsibilities:

- · Oversee all aspects of study process
- Assure timely, high-quality, on-budget performance and complete District satisfaction with Project
- Review all deliverables for accuracy and economic rigor
- Lead major internal project meetings

#### **Experience and Qualifications:**

- · 48 years of experience (38 with the firm)
- Conducted hundreds of comparable water and resource projects including West Valley Water District; Rosamond Community Services District; Palmdale Water District;
- Received his Ph.D. in Economics from the University of Maryland

# Anthony Elowsky, M.A. PROJECT MANAGER, FINANCIAL ANALYST



#### **Project Role and Responsibilities:**

- · Lead day-to-day aspects of the study
- Serve as primary point of contact between RDN and the District
- · Develop and maintain the rate design model
- · Train District staff on model for future analyses

#### **Experience and Qualifications:**

- 20 years of experience (five with the firm)
- Financial/rate consulting experience with the California Rural Water Association, Palmdale Water District, Mid- Peninsula Water District, Quartz Hill Water District, Hi-Desert Mutual Water Company, and Orosi Public Utility District

# Ichiko Kido, M.B.A. SENIOR TECHNICAL ADVISOR



#### Project Role and Responsibilities:

- Review District finances and advise on rate design strategy
- Provide guidance into leading water rate trends including regulatory and legal developments

#### **Experience and Qualifications:**

- 30 years of experience (15 with the firm)
- Financial, rate and fee consulting experience with West Valley Water District, Moulton Niguel Water District; Santa Clarita Valley Water Agency; Napa County

# Bjorn Kallerud, M.Sc. ECONOMIST



#### **Project Role and Responsibilities:**

 Employ econometric modelling on possible use scenarios and develop revenue and expense projections

#### Experience and Qualifications:

- · Six years of experience (four with the firm)
- Specializes in data science & econometric modelling using statistical programming languages R and Python
- Financial/rate consulting experience with Quartz Hill Water District; Santa Clarita Valley Water Agency; California Rural Water Association

## Zachary Van Dinther, B.S. JUNIOR ECONOMIST



#### **Project Role and Responsibilities:**

- Work at the direction of Ms. Kido to organize and analyze all District data
- · Support report writing and model development
- Incorporate District expense projections into financial model

#### **Experience and Qualifications:**

- Four years of experience (three with the firm)
- Financial/rate consulting experience with the Costa Mesa Sanitary District, Lake Arrowhead Community Services District, Mid-Peninsula Water District, and City of California City

#### **SCOPE OF WORK**

#### PROJECT UNDERSTANDING

West Valley Water District currently serves a population of approximately 82,000 through 22,000 service connections in the Cities of Rialto, Fontana, Colton, Jurupa Valley, and unincorporated communities in San Bernardino County. The District's service area is 66 percent built out, with residential lands built to 59 percent of the proposed land use capacity and non-residential lands 75 percent developed.

The District is seeking a consultant to evaluate construction water rates, provide recommended adjustments, if necessary, and deliver a technical memo summarizing the results of the study. The analysis and technical memo will clearly demonstrate the cost basis for recommended water construction rates, ensuring that the District complies with all applicable laws for Special Districts, including Proposition 26. Currently, construction water rates are billed at a flat rate of \$2.76/100 cf. RDN will carefully review the costs basis of the current rates and determine if the current rates adequately cover the District's costs of providing service. The following sub-section outlines our proposed approach to meet District objectives for this effort.

#### SERVICES AND FEES

RDN will conduct a construction rate study to evaluate the sufficiency and equitability of the District's current construction water rates. Upon contract award, RDN will submit a detailed data request ahead of the kick-off meeting, which will include data such as:

- Aggregate water demand (for the last five (5) years)
- Construction water demand (for the last five (5) years)
- Peaking demand data if available
- Financial information (budgets/CIP plans/reserve policies/debt service requirements)
- Water source information
- Accounts/population growth projections
- Water planning documents
- Any issues or concerns regarding current rates

Based on these data, we will evaluate rate alternatives and recommend the construction water rates that best meet District objectives. Our recommended rates will meet revenue requirements and comply with all relevant legal requirements including Proposition 26. We will summarize our analysis and recommendations in a comprehensive Construction Rate Study Memo. The memo will detail each analysis, including cost allocation, revenue requirements analysis, and recommended construction water rates. If desired, RDN can also provide additional public outreach support to inform developers and other stakeholders of the rate adjustments.

#### FEE PROPOSAL

The tables below present RDN's cost proposal and hourly rates, respectively. Our not-to-exceed proposal to provide professional consulting services to conduct the District's 2022 Construction Rate Study is \$13,900. Our proposal assumes remote kick-off and progress meetings. If desired, RDN is available to provide additional services such as in-person meetings or customer outreach support at the hourly rates provided. If selected to perform this effort, RDN welcomes an initial scoping discussion prior to contract award to ensure our proposed scope of services aligns with District objectives for the study.

Table 2. Team RDN Fee Proposal

		Robert D. Niehaus, Inc.				
Tasks	Principal	Senior Advisor	Project Manager	Associate Analyst	Total Hours	Total Cost
Data Collection and Analysis	-	-	8	8	16	\$2,440
Financial Modeling	-	2	4	6	12	\$1,860
Cost Allocation	-	2	8	4	14	\$2,300
Rate Design	1	2	8	4	15	\$2,620
Memo and Models	1	2	10	16	29	\$4,530
Other Direct Costs						\$150
Total Hours	2	8	38	38	86	
Hourly Rate	\$320	\$190	\$175	\$130		
Total Project Costs	\$640	\$1,520	\$6,650	\$4,940	\$1	.3,900

Table 3. RDN Labor Rates

Analyst	Labor Category	<b>Hourly Rate</b>
Robert Niehaus, Ph.D.	Principal	\$290
Ichiko Kido, M.B.A	Senior Advisor	\$190
Anthony Elowsky, M.A.	Project Manager	\$175
Bjorn Kallerud, M.Sc.	Associate Analyst	\$130
Zachary VanDinther, B.S.	Associate Analyst	\$130

This Page Intentionally Left Blank





#### BOARD OF DIRECTORS ENGINEERING, OPERATIONS AND PLANNING COMMITTEE STAFF REPORT

DATE: July 13, 2022

TO: Engineering, Operations and Planning Committee

FROM: Van Jew, Acting General Manager

SUBJECT: TOPOGRAPHIC SERVICES FOR CACTUS AVENUE PIPELINE

**PROJECT** 

#### **BACKGROUND:**

The West Valley Water District ("District") requested proposals from professional firms ("Consultant") to provide topographic consulting services for the design of a 12-inch pipeline in Cactus Avenue from James Street to Alru Street Project ("Project"). The 12-inch diameter pipeline is required to increase the hydraulic reliability of the domestic water distribution system for Pressure Zone 3A. The proposed pipeline is approximately 630 linear feet and will connect to an existing 10-inch butterfly valve (BFV) near James Street to a pipeline located on Alru Street within the right-of-way.

#### **DISCUSSION:**

The District received separate proposals in response to the request from four (4) Consulting firms – CASC Engineering and Consulting ("CASC"), Michael Baker International ("MBI"), West Land Group, Inc. ("WLG"), and The Prizm Group ("TPG").

Consultant	Services Cost
TPG	\$7,355.00
CASC	\$8,140.00
MBI	\$12,320.00
WLG	\$17,700.00

In order to determine the best value for the District, staff first ensured that all proposals received met the minimum requirements in the scope of work. All Consultants proposals offer services that will benefit the Districts needs, however TPG distinguishes themselves by presenting a more focused approach in their proposed service. TGP has successfully conducted the scope of work and provided deliverables as stated in the contract on previous projects with the District. Based on the overall review, and costs, the staff concluded that TPG provided the best value and interest for the District's needs. Attached as **Exhibit A** is the District's Professional Services Agreement and **Exhibit B** is Task Order No. 1 with TPG which includes the submitted Proposal.

#### **FISCAL IMPACT:**

The cost to perform the Project as proposed by TPG is \$7,355.00. This item is included in the Fiscal Year 2022/23 Capital Improvement Budget under the W22011 Zone 3A - 10" pipeline in Cactus. Sufficient funds are available in the project budget to cover the cost.

#### **STAFF RECOMMENDATION:**

Staff recommends that the Committee forward a recommendation to the Board of Directors to authorize entering into a contract with The Prizm Groug in the amount of \$7,355.00 for the topographic services for the 12-inch Pipeline in Cactus Avenue Project.

Respectfully Submitted,

Van Jew

Van Jew, Acting General Manager

RMG:ls

#### <u>ATTACHMENT(S)</u>:

- 1. Exhibit A Professional Services Agreement with TPG
- 2. Exhibit B Task Order No. 1 with TPG

### **EXHIBIT A**



# West Valley Water District

AGREEMENT FOR PROFESSIONAL SERVICES
With

The Prizm Group

# **TABLE OF CONTENTS**

		raye
Section 1.	Term of Agreement	1
Section 2.	Scope and Performance of Services	1
Section 3.	Additional Services and Changes in Services	3
Section 4.	Familiarity with Services and Site	3
Section 5.	Compensation and Payment	4
Section 6.	Required Documentation prior to Performance	4
Section 7.	Project Documents	5
Section 8.	Consultant's Books and Records	5
Section 9.	Status of Consultant	6
Section 10.	Compliance with Applicable Laws	7
Section 11.	Conflicts of Interest	7
Section 12.	Confidential Information; Release of Information	7
Section 13.	Indemnification	8
Section 14.	Insurance	g
Section 15.	Assignment	g
Section 16.	Termination of Agreement	g
Section 17.	Notices	10
Section 18.	General Provisions	11
Exhibit "A"	Task Order	
Exhibit "B"	Key Personnel	
Exhibit "C"	Insurance	

#### AGREEMENT FOR PROFESSIONAL SERVICES

This AGREEMENT FOR PROFESSIONAL SERVICES ("Agreement") effective as of this 21st day of July, 2022 ("Effective Date") is by and between West Valley Water District ("District") and The Prizm Group ("Consultant"). The District and Consultant may be collectively referred to as the "Parties" and individually as a "Party."

## **RECITALS**

**A.** The Parties desire to enter into this Agreement for the purpose of setting forth the terms and conditions upon which Consultant shall provide certain services to District.

## NOW, THEREFORE, THE PARTIES HEREBY AGREE AS FOLLOWS:

## Section 1. Term of Agreement.

- (a) Subject to subsection (b) below, the term of this Agreement will be for a period of one (1) year commencing on the Effective Date and terminating one (1) year after the Effective Date.
- (b) This Agreement shall renew automatically for continuous one (1) year periods for no more than two (2) additional years, unless either Party, prior to the end of the existing one (1) year period, delivers written notice to the other Party, that the Agreement shall not be extended.

## Section 2. Scope and Performance of Services.

- (a) District may, from time to time, by written instructions from the general manager or assistant general manager of the District ("Authorized Representative") issue task orders ("Task Orders") to the Consultant. The Task Order shall be in such form and content as shall be set forth on Exhibit "A" attached hereto and by this reference incorporated herein. The Task Order shall set forth: (i) the scope of services to be performed by Consultant; (ii) the compensation to be paid to Consultant; and (iii) the time to complete the Task Order. The provisions of this Agreement shall apply to all such Task Orders.
  - (b) For each Task Order, Consultant shall confer, as requested, with District representatives to review progress of work elements, adherence to work schedule, coordination of work, scheduling of review and resolution of problems which may develop.
- 22 Consultant will furnish all of the labor, technical, administrative, professional and other personnel, all supplies and materials, equipment, printing,

vehicles, transportation, office space and facilities, and all tests, testing and analyses, calculation, and all other means whatsoever, except as otherwise expressly specified in this Agreement, necessary or proper to perform and complete the services required of Consultant under this Agreement.

- Consultant's designated representative(s) who are authorized to act on its behalf and to make all decisions in connection with the performance of services under this Agreement are listed in Exhibit "B" attached hereto and by this reference incorporated herein ("Key Personnel").
- 24 Consultant represents and warrants that it has the qualifications, experience and facilities necessary to properly perform the services required under this Agreement in a thorough, competent and professional manner. Notwithstanding Section 3 below, in the event Consultant utilizes the services of subcontractors or sub-consultants. Consultant assumes sole and complete responsibility for the performance of the subcontractor or sub-consultant to the specifications provided hereunder for Consultant's work, and no adjustment will be made to Consultant's requirements under this Agreement for timely completion of services, complete performance of services, or delivery of products or deliverables in a timely fashion, and no adjustment will be made to performance deadlines, or compensation due to Consultant, due to or arising from issues Consultant may have with any subcontractor or sub-consultant. Consultant will at all times faithfully, competently and to the best of its ability, experience and talent, perform all services described in this Agreement. In meeting its obligations under this Agreement, Consultant shall employ, at a minimum, generally accepted standards and practices utilized by persons engaged in providing services similar to those required of Consultant under this Agreement.

Consultant warrants it will perform its engineering and design under the Task Order, as more particularly described in Exhibit A ("Task Order") in accordance with the current standards of care and diligence normally practiced by recognized engineering and design firms in performing services of a similar nature. Further, Consultant warrants that the engineering and design performed has been performed in accordance with the then current standards of care and diligence normally practiced by recognized engineering and design firms in performing services of a similar nature. If within one (1) year after substantial completion of the engineering and design work it is shown that there is an error in that work as a result of the Consultant's failure to meet those standards and the District has notified the Consultant in writing of any such error within that period, Consultant shall re-perform such engineering and design work within the original scope of such services, as may be necessary to remedy such error. All costs incurred by Consultant in performing such corrective services shall be the sole responsibility of the Consultant and such costs shall not be reimbursable in any way.

## Section 3. Additional Services and Changes in Services

- 3.1 Consultant will not be compensated for any services rendered in connection with its performance of this Agreement that are in addition to or outside of those set forth in the Task Orders, unless such additional services are authorized in advance and in writing by District.
- 3.2 If Consultant believes that additional services are needed to complete a Task Order, Consultant will provide the Authorized Representative with written notification describing the proposed additional services, the reasons for such services, and a detailed proposal regarding cost.
- 3.3 District may order changes to a Task Order, consisting of additions, deletions, or other revisions, and the compensation to be paid Consultant will be adjusted accordingly. All such changes must be authorized in writing, and executed by Consultant and District. The cost or credit to District resulting from changes in a Task Order will be determined by the written agreement between the Parties.

## Section 4. Familiarity with Services and Site.

- **4.1** By executing this Agreement, Consultant warrants that Consultant shall, prior to undertaking a Task Order:
  - (a) investigate and consider the services to be performed;
  - (b) carefully consider how and within what time frame the services should be performed;
  - (c) understand the facilities, difficulties, and restrictions attending performance of the services under a Task Order; and
  - (d) possesses all licenses required under local, state or federal law to perform the services contemplated by a Task Order, and maintain all required licenses during the performance of such Task Order.
- If services involve work upon any site, Consultant warrants that Consultant has or will investigate the site and will be fully acquainted with the conditions there existing, before commencing its services under a Task Order. Should Consultant discover any latent or unknown conditions that may materially affect the performance of services, Consultant will immediately inform District of such fact and will not proceed except at Consultant's own risk until written instructions are received from the District.

## Section 5. Compensation and Payment.

- **5.1** Subject to any limitations set forth in this Agreement, District agrees to pay Consultant the amounts shown in a Task Order.
- 5.2 Each month during the existence of a Task Order, Consultant shall furnish District with an original invoice for all services performed and expenses incurred during the preceding month in accordance with the fee schedule set forth in the Task Order. The invoice must detail charges by the following categories: labor (by subcategory), reimbursable costs, subcontractor contracts and miscellaneous expenses. The invoice must list, as applicable, the hours worked and hourly rates for each personnel category, the tasks performed, the percentage of the task completed during the billing period, the cumulative percentage completed for each task, and the total cost of the services.
- 5.3 District will independently review each invoice submitted by Consultant to determine whether the work performed and expenses incurred are in compliance with this Agreement. In the event that no charges or expenses are disputed, the invoice will be approved and paid. In the event any charges or expenses are disputed by District, the original invoice will be returned by District to Consultant for correction and resubmission.
- 5.4 Except as to any charges for work performed or expenses incurred by Consultant that are disputed by District, District will use its best efforts to cause Consultant to be paid within thirty (30) days of receipt of Consultant's invoice.
- 5.5 No payment or partial payment to Consultant shall constitute acceptance of any work completed by Consultant or waive any claims by the District for any reason whatsoever.

## Section 6. Required Documentation Prior to Performance.

- **6.1** Consultant will not perform any services under this Agreement until:
  - (a) Consultant furnishes proof of insurance ("Insurance") as required under Exhibit "C" attached hereto and by this reference incorporated herein; and
  - (b) Consultant provides District with a Taxpayer Identification Number.
- 6.2 The District will have no obligation to pay for any services rendered by Consultant in advance of receiving written authorization to proceed for each Task Order, and Consultant acknowledges that any such services are at Consultant's own risk.

## Section 7. Project Documents.

- 7.1 All original maps, models, designs, drawings, photographs, studies, surveys, reports, data, notes, computer programs, files and other documents (collectively, "Project Documents") prepared, developed or discovered by Consultant in the course of providing services under this Agreement will become the sole property of District and may be used, reused or otherwise disposed of by District without the permission of Consultant. Consultant will take such steps as are necessary to perfect or protect the ownership interest of District in such Project Documents. Upon completion, expiration or termination of this Agreement, Consultant shall turn over to District all such original Project Documents in its possession; provided, however, that Consultant may retain copies of Project Documents.
- 72 Except as necessary for the performance of services under this Agreement, no Project Documents prepared under this Agreement, will be released by Consultant to any other person or entity without District's prior written approval. All press releases, including graphic display information to be published, must be approved and distributed solely by District, unless otherwise agreed to in writing by District.

## Section 8. Consultant's Books and Records.

- 8.1 Consultant shall maintain any and all documents and records demonstrating or relating to Consultant's performance of services under this Agreement. Consultant shall maintain any and all ledgers, books of account, invoices, vouchers, canceled checks, or other documents or records evidencing or relating to work, services, expenditures and disbursements charged to District under this Agreement. Any and all such documents or records must be maintained in accordance with generally accepted accounting principles and must be sufficiently complete and detailed so as to permit an accurate evaluation of the services provided by Consultant under this Agreement. Any and all such documents or records must be maintained for three (3) years following the final payment for each Task Order.
- Any and all records or documents required to be maintained by this section must be made available for inspection, audit and copying, at any time during regular business hours, upon written request by District or its designated representatives. Copies of such documents or records must be provided directly to District for inspection, audit and copying when it is practical to do so; otherwise, unless an alternative is mutually agreed upon, such documents and records must be made available at Consultant's address indicated for receipt of notices in this Agreement.

Where District has reason to believe that any of the documents or records required to be maintained by this section may be lost or discarded due to dissolution or termination of Consultant's business, District may, by written request, require that custody of such documents or records be given to a person or entity mutually agreed upon and that such documents and records thereafter be maintained by such person or entity at Consultant's expense. Access to such documents and records shall be granted to District, as well as to its successors-in-interest and authorized representatives.

## Section 9. Status of Consultant.

- Q.1 Consultant is and will at all times remain a wholly independent contractor and not an officer or employee of District. Consultant has no authority to bind District in any manner, or to incur any obligation, debt or liability of any kind on behalf of or against District, whether by contract or otherwise, unless such authority is expressly conferred under this Agreement or is otherwise expressly conferred in writing by District.
- The personnel performing the services under this Agreement on behalf of Consultant will at all times be under Consultant's exclusive direction and control. Neither District, nor any elected or appointed boards, officers, officials, employees or agents of District, will have control over the conduct of Consultant or any of Consultant's officers, subcontractors or subconsultants, employees or agents, except as provided in this Agreement. Consultant warrants that it will not at any time or in any manner represent that Consultant or any of Consultant's officers, employees or agents are in any manner officials, officers, employees or agents of District.
- 9.3 Neither Consultant, nor any of Consultant's officers, employees or agents, will obtain any rights to retirement, health care or any other benefits which may otherwise accrue to District's employees. Consultant expressly waives any claim to any such rights or benefits.

# Section 10. Compliance with Applicable Laws.

Consultant shall keep itself informed of and comply with all applicable federal, state and local laws, statutes, codes, ordinances, regulations and rules in effect during the term of this Agreement.

## Section 11. Conflicts of Interest.

Consultant covenants that neither Consultant, nor any officer, principal nor employee of its firm, has or will acquire any interest, directly or indirectly, that would conflict in any manner with the interests of District or that would in any way hinder Consultant's performance of services under this Agreement. Consultant further covenants that neither Consultant, nor any officer, principal or employee of its firm will make, participate in the making, or in any way attempt to use the position of Consultant to influence any decision of the District in which Consultant knows or has reason to know that Consultant, or any officer, principal or employee of Consultant has a financial interest as defined in Government Code section 87103.

## Section 12. Confidential Information: Release of Information.

- All information gained or work product produced by Consultant in performance of this Agreement will be considered confidential to the full extent permitted by law, unless such information is in the public domain or already known to Consultant. Consultant shall not release or disclose any such information or work product to persons or entities other than District without prior written authorization from an Authorized Representative, except as may be required by law.
- 122 Consultant, its officers, employees, or agents, shall not, without prior written authorization from an Authorized Representative or unless requested by the District counsel, voluntarily provide declarations, letters of support, testimony at depositions, response to interrogatories or other information concerning the work performed under this Agreement. Response to a subpoena or court order will not be considered "voluntary" provided Consultant gives District notice of such court order or subpoena.
- If Consultant, or any officer, employee, or agent of Consultant, provides any information or work product (including Project Documents) in violation of this Agreement, then District shall have the right to reimbursement and indemnity from Consultant for any damages, costs and fees, including attorneys' fees related to any unauthorized disclosure by consultant or, caused by or incurred as a result of Consultant's conduct.
- Consultant shall promptly notify District should, Consultant, its officers, employees, or agents be served with any summons, complaint, subpoena, notice of deposition, request for documents, interrogatories, request for admissions or other discovery request, court order or subpoena from any party regarding this Agreement and the services performed under this Agreement. District retains the right, but has no obligation, to represent Consultant or be present at any deposition, hearing or similar proceeding. Consultant agrees to cooperate fully with District and to provide District with the opportunity to review any response to discovery requests provided by

Consultant. However, this right to review any such response does not imply or mean the right by District to control, direct, or rewrite such response.

## Section 13. Indemnification.

Consultant covenants and agrees that, during the term of this Agreement, any injury suffered as a result of Consultant's services shall be the sole responsibility of Consultant and its successors and assigns and District shall not be liable to Consultant, or any other person or persons whatsoever for any such injury, loss or damage to persons or property unless caused by the negligence or intentional acts of District or its Representatives (as solely defined below). Consultant shall defend, indemnify and hold District, its officers, directors and Representatives ("District Indemnitees") harmless from and against any and all claims, costs, liabilities, debts, demands, suits, actions, causes of action, obligations, proceedings, damages, judgments, liens and expenses of whatever nature, including attorneys' fees and disbursements (collectively, "Claims") which may be made against the District Indemnitees arising out of or in connection with (a) the retention by District of Consultant's services; (b) the performance of or failure to perform, the work covered by this Agreement which is caused or occasioned by any act, action, neglect on the part of Consultant, or its Representatives, in the performance of this Agreement and the work to be done under this Agreement; (c) the death and/or injury to any person or damage to any property (real or personal) and/or economic loss which may be caused or is claimed to have been caused, by the negligence, act or omission of Consultant or its Representatives or its or their property; (d) any violation or alleged violation by Consultant of any law or regulation now or hereafter enacted; and (e) any breach by Consultant of its obligations under this Agreement. The foregoing indemnity shall not apply to the extent any such Claims are ultimately established by a court of competent jurisdiction to have been caused by the negligence or willful misconduct of the District Indemnitees or any of them. District shall make all decisions with respect to its representation in any legal proceeding concerning this section. If Consultant fails to do so. District shall have the right, but not the obligation, to defend the same and charge all of the direct or incidental Claims of such defense, including attorneys' fees and costs, to Consultant and to recover the same from Consultant. The term "Representatives" shall mean employees, representatives, agents, contractors, subcontractors or any other persons directly or indirectly employed by any one of the foregoing or reasonably under the control of any of the foregoing or for whose acts any of the foregoing may be liable.

## Section 14. Insurance.

Consultant agrees to obtain and maintain in full force and effect during the term of this Agreement the Insurance coverages listed in Exhibit "C." All Insurance policies

shall be subject to approval by District as to form and content. These requirements are subject to amendment or waiver if so approved in writing by an Authorized Representative.

## Section 15. Assignment.

- 15.1 The expertise and experience of Consultant are material considerations for this Agreement. District has an interest in the qualifications of and capability of the persons and entities that will fulfill the duties and obligations imposed upon Consultant under this Agreement. Consultant may not assign or transfer this Agreement or any portion of this Agreement or the performance of any of Consultant's duties or obligations under this Agreement without the prior written consent of District. The District can withhold its approval/consent in its sole and absolute discretion. Any attempted assignment will be null and void, and will constitute a material breach of this Agreement entitling District to any and all remedies at law or in equity, including summary termination of this Agreement.
- 152 Consultant must obtain District's prior written approval before utilizing any subcontractors to perform any services under this Agreement, which approval may be withheld in District's sole and absolute discretion. This written approval must include the identity of the subcontractor and the terms of compensation. Approval by District does not imply any agreement to or endorsement by the District as to the competency or capability of any proposed subcontractor or sub-consultant, and District reserves any and all rights against both Consultant and such subcontractor or sub-consultant, for any failure to perform or other breach of any of the provisions of this Agreement, or the standards of performance defined herein, and no waiver is intended or to be implied by District's approval of any subcontractor or sub-consultant.

## Section 16. <u>Termination of Agreement</u>.

- 16.1 District may terminate this Agreement, with or without cause, at any time by written notice of termination to Consultant. In the event such notice is given, Consultant shall cease immediately all work in progress.
- Upon termination of this Agreement, all property belonging exclusively to District which is in Consultant's possession must be returned to District. Consultant shall promptly deliver to District a final invoice for all outstanding services performed and expenses incurred by Consultant as of the date of termination. Compensation for work in progress not based on an hourly rate will be prorated based on the percentage of work completed as of the date of termination.

16.3 Consultant acknowledges District's right to terminate this Agreement as provided in this section, and hereby waives any and all claims for damages that might otherwise arise from District's termination of this Agreement.

## Section 17. Notices.

17.1 All written notices required or permitted to be given under this Agreement will be deemed made when received by the other Party at its respective address as follows:

To District: West Valley Water District

855 West Base Line Road

P. O. Box 920 Rialto, CA 92377

Attention: Van M. Jew, P.E. Acting General Manager

(Tel.) 909-875-1804 (Fax) 909-875-1849

To Consultant: The Prizm Group

310 N. Cota St #1. Corona, CA 92880

Attention: Vincent Kleppe, P.E. Principal Engineer

(Tel.) (951) 737-4406

# \*\* Please send all invoices by:

Email: apinvoices@wvwd.org

or

Mail: West Valley Water District Accounts Payable P.O. Box 190 Rialto, CA 92377

17.2 Notice will be deemed effective on the date personally delivered or transmitted by facsimile. If the notice is mailed, notice will be deemed given three (3) days after deposit of the same in the custody of the United States

- Postal Service, postage prepaid, for first class delivery, or upon delivery if using a major courier service with tracking capabilities.
- **17.3** Any Party may change its notice information by giving notice to the other Party in compliance with this section.

## Section 18. General Provisions.

- **18.1 Authority to Execute.** Each Party represents and warrants that all necessary action has been taken by such Party to authorize the undersigned to execute this Agreement and to bind it to the performance of its obligations hereunder.
- **18.2 Binding Effect.** Subject to Section 15, this Agreement is binding upon the heirs, executors, administrators, successors and assigns of the Parties, including any subcontractors or sub-consultants of Consultant.
- **18.3 Entire Agreement.** This Agreement, including the attached Exhibits "A" through "C," is the entire, complete, final and exclusive expression of the Parties with respect to the matters addressed in this Agreement and supersedes all other agreements or understandings, whether oral or written, between Consultant and District prior to the execution of this Agreement.
- **18.4 Modification of Agreement.** No amendment to or modification of this Agreement will be valid unless made in writing and approved by Consultant and approved in writing by the Board of Directors of the District, or in writing by the General Manager, if such power has been delegated to General Manager. The Parties agree that this requirement for written modifications cannot be waived and that any attempted waiver will be void.
- **18.5 Facsimile Signatures.** Amendments to this Agreement will be considered executed when the signature of a Party is delivered by facsimile transmission. Such facsimile signature will have the same effect as an original signature.
- **18.6 Waiver.** Waiver by any Party to this Agreement of any term, condition, or covenant of this Agreement will not constitute a waiver of any other term, condition, or covenant. Waiver by any Party of any breach of the provisions of this Agreement will not constitute a waiver of any other provision, or a waiver of any subsequent breach or violation of any provision of this Agreement. Acceptance by District of any services by Consultant will not constitute a waiver of any of the provisions of this Agreement.
- **18.7 Interpretation.** This Agreement will be interpreted, construed and governed according to the laws of the State of California. Each Party has had the opportunity to review this Agreement with legal counsel. The Agreement will be construed simply, as a whole, and in accordance with its

- fair meaning, and without resort to rules regarding draftsmanship. It will not be interpreted strictly for or against either Party.
- 18.8 Severability. If any provision of this Agreement shall be ruled invalid, illegal or unenforceable, the Parties shall: (a) promptly negotiate a substitute for the provisions which shall to the greatest extent legally permissible, effect the intent of the Parties in the invalid, illegal or unenforceable provision, and (b) negotiate such changes in, substitutions for or additions to the remaining provisions of this Agreement as may be necessary in addition to and in conjunction with subsection (a) above to give effect to the intent of the Parties without the invalid, illegal or unenforceable provision. To the extent the Parties are unable to negotiate such changes, substitutions or additions as set forth in the preceding sentence, and the intent of the Parties with respect to the essential terms of the Agreement may be carried out without the invalid, illegal or unenforceable provisions, the balance of this Agreement shall not be affected, and this Agreement shall be construed and enforced as if the invalid, illegal or unenforceable provisions did not exist.
- **18.9 Venue.** The Parties agree any action or proceeding to enforce or relating to this Agreement shall be brought exclusively in the federal court located in Riverside County, California or state court located in San Bernardino County, California and the Parties hereto consent to the exercise of personal jurisdiction over them by such courts for purposes of any such action or proceeding.
- **18.10 Disputes.** If any disputes should arise between the Parties concerning the work to be done under this Agreement, the payments to be made, or the manner of accomplishment of the work, Consultant shall nevertheless proceed to perform the work as directed by District pending settlement of the dispute.
- **18.11 Cooperation.** Consultant shall cooperate in the performance of work with District and all other agents.
- **18.12 Time of Essence.** Time shall be of the essence as to all dates and times of performance contained in this Agreement.
- **18.13 Counterparts.** This Agreement may be signed and delivered in any number of counter parts, each of which, when signed and delivered, shall be an original, but all of which shall together constitute one and the same Agreement.

**IN WITNESS WHEREOF**, the Parties have caused this Agreement to be executed effective as of the day and year first above written.

DISTRICT:				
WEST VALLEY WATER DISTRICT, a public agency of the State of California				
Bv				
By Channing Hawkins, President				
Bv				
By Van M. Jew, P.E., Acting General Manager				
By Peggy Asche, Board Secretary				
Peggy Asche, Board Secretary				
APPROVED AS TO FORM:				
TAFOYA LAW GROUP, APC				
Bv				
By Robert Tafoya				
CONSULTANT:				
The Prizm Group				
Ву				
Name				
Its				

# EXHIBIT A TASK ORDER



	TASK	ORDER NO. 1
•		) is executed this day of, 2022 District, a public agency of the State of California("Consultant").
		RECITALS
A	On or about	. 2022 District and Consultant executed that

- A On or about\_\_\_\_\_\_\_, 2022 District and Consultant executed that certain Agreement for Professional Services ("Agreement").
- B. The Agreement provides that the District will issue Task Orders from time to time, for the provision of certain services by Consultant.
- C. Pursuant to the Agreement, District and Consultant desire to enter into this Task Order for the purpose of setting forth the terms and conditions upon which Consultant shall render certain services to the District.

## NOW, THEREFORE, THE PARTIES HERETO HEREBY AGREE AS FOLLOWS:

- 1. Consultant agrees to perform the services set forth on Exhibit "1" attached hereto and by this reference incorporated herein.
- 2. Subject to any limitations in the Agreement, District shall pay to Consultant the amounts specified in Exhibit "2" attached hereto and by this reference incorporated herein. The total compensation, including reimbursement for actual expenses, may not exceed the amount set forth in Exhibit "2," unless additional compensation is approved in writing by the District.
- 3. Consultant shall perform the services described in Exhibit "1" in accordance with the schedule set forth in Exhibit "3" attached hereto and by this reference incorporated herein. Consultant shall commence work immediately upon receipt of a notice to proceed from the District. District will have no obligation to pay for any services rendered by Consultant in advance of receipt of the notice to proceed, and Consultant acknowledges that any such services are at Consultant's own risk.
- 4. The provisions of the Agreement shall apply to this Task Order. As such, the terms and conditions of the Agreement are hereby incorporated herein by this reference.

## [SIGNATURES APPEAR ON FOLLOWING PAGE]

**IN WITNESS WHEREOF**, the parties have caused this Task Order to be executed effective as of the day and year first above written.

DISTRICT.	
DISTRICT:	
WEST VALLEY WATER DISTRICT, a public agency of the State of California	
Van M. Jew, P.E., Acting General Manager	
Peggy Asche, Board Secretary	
CONSULTANT:	
Vendor Name Here	
Ву	
Name	
Ву	
Name	
Its	

EXHIBIT "1"

то

TASK ORDER NO. 1

**SCOPE OF SERVICES** 



EXHIBIT "2"

то

TASK ORDER NO. 1

# **COMPENSATION**



EXHIBIT "3"

ТО

TASK ORDER NO. 1

SCHEDULE



# **EXHIBIT B**

# **KEY PERSONNEL**

# **KEY PERSONNEL**

1. Consultant's designated representative(s) who are authorized to act on its behalf and to make all decisions in connection with the performance of services under this Agreement are:

Vincent Kleppe, P.E., Principal Engineer

# **EXHIBIT C**

# **INSURANCE**

### **INSURANCE**

**A. General Requirements**. Before commencing the performance of services under this Agreement, and at all other times this Agreement is effective, Consultant must procure and maintain the following types of insurance with coverage limits complying, at a minimum, with the limits set forth below:

Type of Insurance	<u>Limits (combined single)</u>

Commercial General Liability: \$1,000,000
Business Automobile Liability \$1,000,000
Professional Liability \$1,000,000

Workers Compensation Statutory Requirement

- B. **Commercial General Liability Insurance**. The amount of insurance set forth above must be a combined single limit per occurrence for bodily injury, personal injury, and property damage for the policy coverage. The insurance must be on an "occurrence" not a "claims made" basis.
- C. **Business Automobile Insurance**. Automobile coverage must be written on forms subject to the written approval of District.
- D. **Professional Liability Insurance**. This coverage must be on an "occurrence" basis, including coverage for contractual liability. The Professional Liability Insurance required by this Agreement must be endorsed to be applicable to claims based upon, arising out of or related to services performed under this Agreement.
- E. **Workers Compensation**. Consultant must have a State of California approved policy form providing the statutory benefits required by law with employer's liability limits of no less than \$1,000,000 per accident for all covered losses, or Consultant must provide evidence of an approved self-insurance program.
- F. **Additional Insureds**. Each Commercial General Liability Insurance policy and Business Auto Insurance policy must provide that the <u>District</u>, its officials, officers, <u>employees</u>, <u>agents and volunteers</u> are "additional insureds" under the terms of the policy, and must provide that an act or omission of one the insureds will not reduce or avoid coverage to the other insureds.
- G. **Deductibles and Self-Insured Retention**. Any deductibles or self-insured retentions applicable to the insurance policies required under this Agreement must be declared to and approved by District. In no event may any required insurance policy have a deductible, self-insured retention or other similar policy provision in excess of \$50,000 without prior written approval by District in its sole discretion. At the option of District, either the insurer will reduce or eliminate such deductibles or self-insured retentions with respect to the District's additional insureds or Consultant will procure a bond guaranteeing payment of any losses, damages, expenses, costs or settlements up to the amount of such deductibles or self-insured retentions.

- H. **Primary Insurance**. Each of the insurance policies maintained by Consultant under this Agreement must state that such insurance will be deemed "primary" so that any insurance that may be carried by District will be deemed excess to that of Consultant. This endorsement must be reflected on forms as determined by District.
- I. Certificates of Insurance and Endorsements. Prior to commencing any services under this Agreement, Consultant must file with the District certificates of insurance and endorsements evidencing the existence of all insurance required by this Agreement, along with such other evidence of insurance or copies of policies as may reasonably be required by District. These certificates of insurance and endorsements must be in a form approved by the Legal Counsel. Consultant must maintain current certificates and endorsements on file with District during the term of this Agreement reflecting the existence of all required insurance. Each of the certificates must expressly provide that no material change in the policy, or termination thereof, will be effective except upon 30 days' prior written notice to District by certified mail, return receipt requested. The delivery to District of any certificates of insurance or endorsements that do not comply with the requirements of this Agreement will not waive the District's right to require compliance.
- J. **Insurance Rating**. All insurance required to be maintained by Consultant under this Agreement must be issued by companies licensed by or admitted to conduct insurance business in the State of California by the California Department of Insurance and must have a rating of A or better and Class VII or better by the latest edition of A.M. Best's Key Rating Guide.
- K. Aggregate Limits. The aggregate limits for each insurance policy required under this Agreement must apply separately and solely to the services performed under this Agreement. If the required policies do not have an endorsement providing that the aggregate limit applies separately to the services being performed, or if defense costs are included in the aggregate limit, then the required aggregate limits must be increased to an amount satisfactory to District.
- L. **Waiver of Subrogation Rights**. Consultant and each insurer providing any insurance required by this Agreement must waive all rights of subrogation against District, its officials, officers, employees, agents and volunteers, and each insurer must issue a certificate to the District evidencing this waiver of subrogation rights.
- M. **Failure to Maintain Required Insurance**. If Consultant, for any reason, fails to obtain and maintain the insurance required by this Agreement, District may obtain such coverage at Consultant's expense and deduct the cost of such insurance from payments due to Consultant under this Agreement or may terminate the Agreement.
- N. **Effect of Coverage**. The existence of the required insurance coverage under this Agreement shall not be deemed to satisfy or limit Consultant's indemnity obligations under this Agreement. Consultant acknowledges that the insurance coverage and policy limits set forth in this Agreement constitute the minimum coverage and policy limits required. Any insurance proceeds available to District

in excess of the limits and coverage required by this Agreement, and which is applicable to a given loss, must be made available to District to compensate it for such losses.

# **EXHIBIT B**

## TASK ORDER NO. 1

# **Topographic Services for the 12-inch Pipeline in Cactus Avenue**

This Task Order ("Task Order") is executed this 21<sup>st</sup> day of July, 2022, by and between West Valley Water District, a public agency of the State of California ("District") and The Prizm Group ("Consultant").

## **RECITALS**

- A. On or about <u>July 21<sup>st</sup></u>,2022, District and Consultant executed that certain Agreement for Professional Services ("Agreement").
- B. The Agreement provides that the District will issue Task Orders from time to time, for the provision of certain services by Consultant.
- C. Pursuant to the Agreement, District and Consultant desire to enter this Task Order for the purpose of setting forth the terms and conditions upon which Consultant shall render certain services to the District.

# NOW, THEREFORE, THE PARTIES HERETO HEREBY AGREE AS FOLLOWS:

- 1. Consultant agrees to perform the services set forth on Exhibit "1" attached hereto and by this reference incorporated herein.
- 2. Subject to any limitations in the Agreement, District shall pay to Consultant the amounts specified in Exhibit "2" attached hereto and by this reference incorporated herein. The total compensation, including reimbursement for actual expenses, may not exceed the amount set forth in Exhibit "2," unless additional compensation is approved in writing by the District.
- 3. Consultant shall perform the services described in Exhibit "1" in accordance with the schedule set forth in Exhibit "3" attached hereto and by this reference incorporated herein. Consultant shall commence work immediately upon receipt of a notice to proceed from the District. District will have no obligation to pay for any services rendered by Consultant in advance of receipt of the notice to proceed, and Consultant acknowledges that any such services are at Consultant's own risk.
- 4. The provisions of the Agreement shall apply to this Task Order. As such, the terms and conditions of the Agreement are hereby incorporated herein by this reference.

## [SIGNATURES APPEAR ON FOLLOWING PAGE]

IN WITNESS WHEREOF, the parties have caused this Task Order to be executed effective as of the day and year first above written.

**DISTRICT:** 

WEST VALLEY WATER DISTRICT, a public agency of the State of California
By Van M. Jew, P.E., Acting General Manager
By Peggy Asche, Board Secretary
CONSULTANT:
The Prizm Group
By
Name
Its

# EXHIBIT "1"

TO

# **TASK ORDER NO. 1**

# **SCOPE OF SERVICES**

Topographic Services per the attached proposal dated July 1, 2022



July 1, 2022

West Valley Water District Attn: Rene Gabaldon 855 West Baseline Rialto, CA 92377

**Subject:** Proposal for Cactus Avenue Pipeline Replacement Project in Rialto, CA.

Dear Rene:

The Prizm Civil Engineers and Land Surveyors Group, Inc. DBA "The Prizm Group (**TPG**) is pleased to provide this proposal to provide surveying services for the subject project. Our Scope of Services and Schedule are outlined as follows and are based upon our review of maps of the site and conversations with you.

**TPG** will prepare one permanent construction easement legal description and plat and one temporary construction easement legal description and plat for a water improvement project crossing private property. **TPG** will also prepare the grant documents from a template provided by client. We understand that client will provide the location and dimensions of the easements and no field surveying will be required.

If you have any questions regarding this proposal, please contact me at (951)-737-4406.

Sincerely,

Vincent Kleppe, PE, PLS, MS

Durint Kleppe

Principal Engineer The Prizm Group

wvwd Cactus Avenue.docx

## **Scope of Services**

## 1. Records Research and Topographic Survey

**TPG** will research available record information pertaining to the project alignment including: Tract Maps, Records of Survey, Parcel maps, and Right of Way maps. Centerline information from these maps will be used to tie the survey to the underlying survey fabric.

**TPG** will perform a control survey of the proposed pipeline alignment to recover street centerline monumentation to be incorporated into the base mapping. **TPG** will conduct a ground topographic survey of the project area from right of way to right of way, and 50 feet beyond each end of the proposed pipeline alignment. Vertical control will be established by referencing the survey to a City or County benchmark nearest to the site on the NAVD88 datum. The basis of coordinates for the survey will be a local coordinate system based on found monuments of record. During the field survey **TPG** will survey the locations of hard scape, visible utilities, street improvements, trees over 2 inches in diameter, and the general ground surface geometry in the project area on an approximate 25 foot grid. **TPG** will download the survey data and prepare the base survey map in an Auto Cad format showing street centerlines, rights of way, topographic information at 40 scale, and one foot contours. **TPG** will complete the base map by plotting the property sidelines, street centerline and right of way.

**Hourly breakdown:** 16x110, 5x165, 18x265 **Fee:** \$7,355.00

### **Additional Services**

This proposal is our professional appraisal of the cost required to complete the included items and is valid for ninety (90) days. Services which are not specifically identified herein as services to be performed by **The Prizm Group**, including staking, are considered to be *additional services* for the purposes of this agreement. Client may request that **The Prizm Group** perform services which are additional services. However, any task that we are requested to provide beyond the above listed scope of services will be billed to the client on an hourly basis unless a prior agreement for compensation is reached. Our staff will notify the client of these tasks in a timely manner to establish additional scope, schedule and fee.

### **Exclusions**

Consulting services relating to any of the following tasks may be completed by the consultant if negotiated under a separate agreement for a separate fee; but are presently excluded from *this agreement*.

- Any service not specifically identified in the scope of services.
- Utility Research
- County and agency fees
- Plan check or Permit fees
- Soils/Geotechnical reports
- Special expending
- Corner Records
- Recording Easement Deeds

### **Project Team**

**TPG** has performed many similar surveys for this type of project. Survey work shall be accomplished using leica gps equipment and a robotic total station with dual axis compensation, with full data collection interface. All fieldwork will be conducted under the personal direction of Vincent Kleppe PLS No. 7181.

# **Project Schedule**

**TPG** can commence records research within one week of notice to proceed. We anticipate the topographic base mapping to be completed within three weeks of notice to proceed.

In accordance with Title 16, California Code of Regulations, Section 463.5, notice is hereby given that the California Board currently licenses the principals of this firm for Professional Engineers and Land Surveyors.

# **EXHIBIT "2" TO**

# **TASK ORDER NO. 1**

# **COMPENSATION**

The fee estimated for Topographic Services for the 12" Pipeline in Cactus Avenue is \$7,355.00.

TASK	DESCRIPTION	COST
Task 1 – Records Research	Research available record information	
Task 2 – Topographic Survey	Control survey	
	Total Cost	\$7,355.00

#### **EXHIBIT "3"**

## TO TASK ORDER NO. 1

#### **SCHEDULE**

The Tentative Schedule for the Topographic Services for the 12-inch pipeline in Cactus Avenue is included in the proposal.



## BOARD OF DIRECTORS ENGINEERING, OPERATIONS AND PLANNING COMMITTEE STAFF REPORT

DATE: July 13, 2022

TO: Engineering, Operations and Planning Committee

FROM: Van Jew, Acting General Manager

SUBJECT: SERVER AND SOFTWARE UPGRADE FOR SUPERVISORY CONTROL

AND DATA ACQUISITION (SCADA) SYSTEM

#### **BACKGROUND:**

West Valley Water District (District's) SCADA system is the control center and user interface for the automation at each District facility. The SCADA system monitors reservoir levels and automatically starts and stops groundwater wells and booster pump stations. Upgrading the server hardware and updating the software is necessary to ensure that the system remains reliable and secure. The last update was completed in 2017.

#### **DISCUSSION:**

The contractor and system integrator chosen when the District's SCADA system was constructed was Tesco Controls, and a proprietary Tesco owned system was chosen. Therefore, upgrades and updates to the SCADA system can only be performed by Tesco.

The proposed scope of work is per attached **Exhibit A**, and includes cybersecurity features, which is an emerging issue for utility companies that use SCADA systems such as water and electrical utilities as they can be targets for terrorism. The upgrades and updates discussed in the Tesco proposal will enhance the security of the District's SCADA system.

Below is a cost summary and **Exhibit B** details the sole source justification.

Proposed Services		Total
SCADA System H	Tardware and Professional Services	\$166,095.00

#### **FISCAL IMPACT:**

This item is included in the Fiscal Year 2022/2023 Capital Budget with a budget of \$185,000.00.

#### **STAFF RECOMMENDATION:**

Staff recommends that the Committee forward a recommendation to the Board of Directors to

approve retaining Tesco Controls, Inc. in the amount of \$166,095.00 to perform the SCADA upgrade and update the server and software for the SCADA system.

Respectfully Submitted,

# Van Jew

Van Jew, Acting General Manager

VJ:jc

#### **ATTACHMENT(S)**:

- 1. Exhibit A Tesco Proposal
- 2. Exhibit B Sole Source Justification

# **EXHIBIT A**



Corporate Office

8440 Florin Road, Sacramento, CA 95828 P.O. Box 299007, Sacramento, CA 95829 PH: 916.395.8800 FX: 916.429.2817

To: West Valley Water District

Quote Date: March 15, 2022

Attn: John Martin

Quote No.: 22C126Q01

: West Valley Water District Supervisory Control and Data Acquisition

(SCADA) Upgrade, Budgetary Estimate

Thank you for your continued interest in TESCO products, services, and solutions. We are pleased to quote the following scope of work pertaining to the above-referenced project.

The following proposal shall include required hardware, software, and engineering services to upgrade the existing SCADA system with the latest sever hardware including latest Microsoft Windows operating systems and SCADA software package. This will include and not limited to, upgrade of the District's current Wonderware Intouch, Historian, and alarm software licenses. Upgraded Wonderware Software licenses shall be furnished by West Valley Water District for installation and configuration by TESCO. It is the intent of this proposal to upgrade, furnish, and configure the host SCADA servers in a VMWare ESXi Virtualized configured system.

Any and all software and licensing including Wonderware software, communication servers/drivers, computer software, and Microsoft software shall be relinquished and registered to the District. It is understood the District has maintained the Wonderware Customer First software support contract and will incur no costs for the Wonderware license version upgrade. Wonderware software package and Customer First software support subscription is not included within this proposal.

TESCO understands the upgrade will be a hardware and software refresh of the existing configuration and the existing SCADA screens shall be reused for graphical interface of all current sites. The system hardware shall include new/updated virtual host servers, Network attached storage (NAS) device, UPS, pre-configured network router, switches, and firewall. The new/updated hardware package shall also include four (4) view node operator workstations (thin clients), each with 24" monitor, keyboard and mouse. The scope shall also include new black & white printer, color laser printer, and alarm printer.

TESCO shall provide material and equipment submittals with technical data for review and approval prior to procurement of the proposed system equipment. The submittal package will include a project schedule with milestones for review and acceptance by the District. The District will be furnished a system installation and cut over plan in order to minimize downtime and interruption of communication to the District's water distribution system during implementation.

TESCO shall also provide O&M and software manuals for new computer and software systems, perform field integration of the new system including startup, testing, and commissioning for a <u>turn-key upgrade</u> of the existing SCADA system. This shall include demonstration testing and system training prior to the District's final acceptance.

West Valley Water District Supervisory Control and Data Acquisition (SCADA) Upgrade, Budgetary Estimate

## SCADA System Software, Hardware, and Services

Item	<b>Description</b>	
1	SCADA System Hardware Components to Include:  Qty. of (2) Dell PowerEdge Tower series servers, Intel Xeon processor, dual 2TB HDD, 32GB RAM, DVD ROM, redundant P/S, Windows Server standard OS, Virtualization software VMWare ESXI, Productivity Software Microsoft Office Pro.	
	<ul> <li>Qty. of (4) Thin clients each with 24" Ultra sharp monitor, keyboard and mouse</li> <li>Network attached storage (NAS) device, rackmount with Qty. of (2) 4TB Hard drives</li> <li>WIN-911 upgrade with modems</li> </ul>	
	<ul> <li>Qty. of (3) Printers (Black &amp; White, Color Printer, &amp; Alarm Printer)</li> <li>Qty. of (1) 3KVA UPS</li> <li>Qty. of (1) Router, Ethernet Switch, and Firewall</li> <li>Qty. of (1) GPS Network Time Server (Time Machine)</li> </ul>	
	Qty. of (1) TESCO NET OPC driver	
2	TESCO Professional Services to Include:  Project Engineering: (project management, system diagram / communication overview diagram, submittals, develop project schedule, system cut over plan, factory and field test schedules, and training schedule, and O&M's)  SCADA Configuration:	
	<ul> <li>Setup and installation of upgraded and new software packages including Microsoft, District furnished Wonderware licenses, TESCO OPC, and client access licenses</li> <li>Import existing SCADA database, graphics, trends, setpoints, alarms, etc.</li> </ul>	
	<ul> <li>Perform factory test</li> <li>Perform on site implementation, installation, and setup</li> <li>Perform startup, operational test, and SCADA training,</li> <li>Network &amp; Telemetry: setup and configuration of SCADA network devices, including firewall, router, and switches</li> </ul>	
	TOTAL FOR ITEMS 1 & 2:	\$166,095.00

- As part of TESCO's established standards, we will partner with West Valley Water District to include the following base procedures to address some of the most critical aspects of the cybersecurity of your system (please note, we do recommend a full cybersecurity assessment of your process control system in addition to our base procedures that have been included in this quote):
  - 1. Document the installed equipment for tracking purposes and define who within the District will be responsible for the new equipment
  - 2. Apply strict controls to all removable media such as USB ports and CD/DVD drives
  - 3. Disable auto-run at the BIOS & operating system levels (to the extent that the manufacture allows)
  - 4. Update all computer firmware to the latest appropriate versions
  - 5. Secure the configurations, enable security logging, and track all remote access to the system
  - 6. Install the latest approved patches for the operating system and all installed software packages
  - 7. Disable unnecessary operating system services to minimize known vulnerabilities
  - 8. Limit the use of administrator rights to the extent necessary on all operating systems

West Valley Water District Supervisory Control and Data Acquisition (SCADA) Upgrade, Budgetary Estimate

TESCO CONTROLS, INC.

- Configure operating system security through the use of a Domain Controller installed within a virtual machine for the SCADA application and supporting software modules (to the extent that the manufacture allows)
- 10. Change all default passwords on all hardware and software to strong managed passwords (to the extent that the manufacture allows)
- 11. Configure auto-logout within all SCADA application software (system becomes view only)
- 12. Configure auto-lockout (after three failed login attempts) on all operating systems and networking equipment (provided by TESCO) to the extent that the manufacture allows
- 13. Clock synchronization on all devices (provided by TESCO) by utilization of a network time server so that all timestamps within the various event and security logs are synchronized (to the extent that the manufacture allows)
- 14. Enable security logging on all equipment that we provide and restrict access to configuration settings and security settings (to the extent that the manufacture allows)
- 15. Follow strict internal change management policies and procedures to ensure that any changes to hardware or software are documented to ensure that the control system is protected against improper modifications prior to and during commissioning
- 16. Perform verification of industrial grade remote access device to ensure that all physical access to the device is tightly controlled (to the extent that the manufacture allows)
  - a. Implement a default deny all rule
  - b. Implement egress filters where there is no need for outbound traffic (block internet access for staff)
  - c. Enable and monitor firewall logs to look for anomalous traffic
- 17. Utilize the existing VPN appliance for remote access to the control system
  - a. Change the TCP port numbers for well-known remote access protocols from their defaults
  - b. Configure VPN such that split tunneling is not allowed
  - c. Monitor and log all remote access sessions
  - d. Require the use of strong passwords
- 18. Implement secure backup procedures to ensure that the District can recover their systems completely should there ever be a security breach
- 19. Create comprehensive software and configuration backups and securely store them at TESCO
- 20. Provide a confidentiality agreement and a Service Level Agreement with TESCO that provides 24/7/365 availability of TESCO resources in the event of an emergency

West Valley Water District Supervisory Control and Data Acquisition (SCADA) Upgrade, Budgetary Estimate

TESCO CONTROLS, INC.

#### Terms and Conditions

- Quote is firm for 90 days unless otherwise stated.
- Submittals: Submittal will be provided approximately <u>8-10</u> weeks after receipt of purchase order, written notice of intent, or notice to proceed.
- Delivery: to be scheduled approximately <u>20-24</u> weeks minimum after submittal approval.
- TESCO's price does include applicable sales tax, use tax, and applicable fees.
- TESCO price is FOB factory, full freight allowed.
- TESCO warranties against defect in design workmanship and materials for a period of one year from date of
  installation, and does not exceed 18 months from the date of shipment from the factory.
- TESCO carries liability insurance, with full workman's compensation coverage.
- Terms are net 60 days on approved credit accounts.
- Interest will be applied to all past due invoices.
- All merchandise sold is subject to lien laws.
- Final retention to be paid within 30 days after the project notice of completion.

Please feel free to contact us at (916) 395-8800 to discuss any questions or comments you may have regarding this quotation.

Sincerely,

**Richard Martinez** 

Technical Sales

TESCO Controls, Inc.

(916) 395-8800

(916) 730-9936 - Mobile

rmartinez@tescocontrols.com

Kichind Martiney

# **EXHIBIT B**

#### TESCO SCADA SERVER UPGRADE AND SOFTWARE UPDATE

#### **Sole Source Justification**

#### 1. Why do we need to acquire the goods and services?

The District's SCADA system requires periodic equipment upgrades and updates to remain reliable and secure from any type of cybersecurity threat. The system is now due for these upgrades and updates.

#### 2. Why are the goods or services the only ones that can meet your needs?

While the District's SCADA system has a redundant server, which is also being upgraded and updated during this project, the District does not have an alternative way of operating the equipment that produces and pumps water throughout the District without a SCADA system.

#### 3. Were alternative goods/services evaluated? If yes, why are those unacceptable?

The SCADA system in use by the District is Proprietary to Tesco, so the work associated with this project can only be performed by Tesco.

#### 4. What efforts were made to get the best price?

The Proposal provided by Tesco was evaluated to ensure it included only what was necessary to complete the project and ensure that cybersecurity concerns are addressed.

#### 5. Why is price fair and reasonable?

The Proprietary nature of the SCADA system currently in use by the District restricts the District from using System Integrators other than Tesco, however the District receives 24/7 remote dial-in support and constant cybersecurity support from Tesco.

#### 6. What impact is there if the sole source is not used?

The alternative to our existing proprietary SCADA system is a capital project to replace the entire SCADA system which includes servers, programming, radio telemetry (communication system), and the radio telemetry/PLC equipment at each facility with a non-proprietary SCADA system. This capital project is currently under consideration and the first step is part of the planning for the O.P. Roemer Expansion Project, however an update/upgrade for the servers is needed now to ensure reliability and security for the system currently in use.

Recommendation:	
Supervisor/Department Head Signature: 1	Date: 7/6/27
Supervisor/Department Head Print Name: 52 Schack	
General Manager Signature:	Date: 7/6/22
General Manager Print Name:	



## BOARD OF DIRECTORS ENGINEERING, OPERATIONS AND PLANNING COMMITTEE STAFF REPORT

DATE: July 13, 2022

TO: Engineering, Operations and Planning Committee

FROM: Van Jew, Acting General Manager

SUBJECT: BOOSTER PUMP TO IMPROVE THE WATER PRESSURE FOR A

**CUSTOMER IN A REMOTE AREA** 

#### **BACKGROUND:**

West Valley Water District (District) serves quality drinking water to 23,953 connections within the Cities of Rialto, Fontana, Colton, Jurupa Valley and to unincorporated areas of San Bernardino County. Of these connections, 2 connections are in a remote area of Fontana and have water meters that are hundreds of feet between the home. What make these 2 connections unique are that these customers have their own auxiliary system, which they operate and maintain their own storage tank and pump equipment behind the meter and that they are their own constant water pressure system.

#### **DISCUSSION:**

Many factors influence the final water pressure in the home. The District's water system is pressurized by a combination of gravity and booster pumps. The elevation of the home relative to both the height of the water tank and location of the water pipe and/or meter can make a significant difference. As the water in the tank is depleted, the pressure falls, and that is when homeowners experience fluctuations or low water pressure.

When the water level in Reservoir 3A1, the source water for these 2 connections, is below 18 feet, the users' auxiliary system does not get adequate pressure from the District to pump into the users' water tank. In 2020, the District installed a small booster pump for 1 of the 2 remote connections, in front of the meter at 12345 Adams Road in Fontana due to weekly low-pressure inquiries during summer months for the past years. District staff has identified a need to install a booster pump to the remaining 1 remote connection to eliminate low-pressure inquires at 11660 Alder Road in Fontana. The cost of the booster pump is about \$1,400.00. District staff will perform the installation.

#### **FISCAL IMPACT:**

This item is included in the Fiscal Year 2022/2023 Operating Budget and will be funded project number GL 100-5210-540-5614 titled "Repair & Maintenance/Structures/Facility with a budget of

#### **STAFF RECOMMENDATION:**

Staff recommends that the Engineering, Operations and Planning Committee forward a recommendation to the Board of Directors to authorize installing a booster pump to improve the water pressure for a customer in a remote area.

Respectfully Submitted,

Van Jew

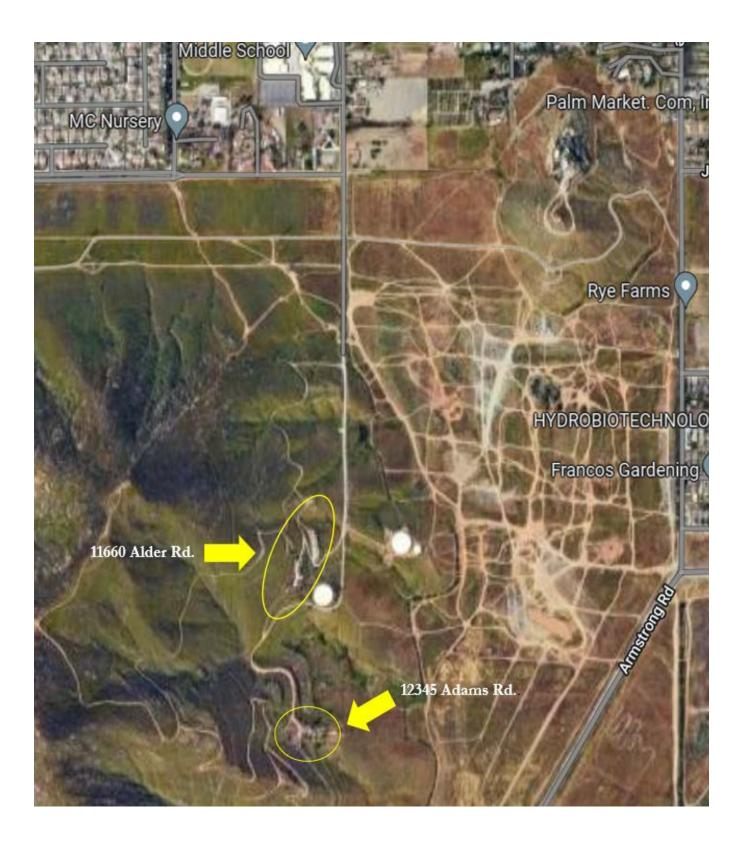
Van Jew, Acting General Manager

VJ:jc

## **ATTACHMENT(S)**:

- 1. Exhibit A Map
- 2. Exhibit B Quotes

# Map



# **EXHIBIT B**



Home Cart Contents

#### **SHOPPING CART**

Product(s)	Price per.	Qty.	Total
A. riald 6010- 00 1 2 1 17 0 17 0 17 0 17 0 17 0 17 0 1	\$1,387.29	1 <u>x Remove</u>	\$1,387.29
		Total:	\$1387.29

Update Cart

**Continue Shopping** 

Proceed To Checkout

#### **CONNECT WITH US**

- **f** Find Us on Facebook
- Follow us on Twitter
- Watch us on YouTube
- Read our Blog
- View us on Instagram
- in Network with us on Linkedin

# **QUESTIONS?**



#### SECURE SHOPPING

3.n.b

Hello

Select your address

All w

pressure booster pump for home

Account & Lists +

& Orders

0

All Best Sellers Amazon Basics Customer Service

New Releases Prime -

Today's Deals Music Books

Registry

June is Pride Month

Smart Home

**Tools & Home Improvement** 

**Best Sellers** 

Deals & Savings

Gift Ideas

**Power & Hand Tools** 

**Lighting & Ceiling Fans** 

Kitchen & Bath Fixtures

FLUENTPOWER 1/3HP Utility Pump 2300GPH Submersible Sump Pump, Drain Clean Water for Basement Flood...

1,284 \$51.99 \prime

Back to results

Sponsored



Click image to open expanded view







# DuraMAC 1/2HP Booster Pump 115V (20 GPM Max)

**Brand: DuraMAC** 

18 ratings

\$1,39750

Get 3% back on this item with the Amazon Rewards Visa Card.

**Brand** 

**DuraMAC** 

Color

Stainless Steel

Material

Stainless Steel

Style Item

Multistage 17.5 x 8 x 25.5 inches

**Dimensions** 

LxWxH

See more

#### About this item

- MINIMUM INCOMING PRESSURE: 35 PSI
- · Easy Set-Up Installation
- · Digital Control for Three Modes of Operation
- **Durable Stainless Steel and No-Lead Brass** Connections
- > See more product details

New (2) from \$1,397.50 & FREE Shipping



FREE delivery June 14 - 15. Details

Select delivery location

Only 10 left in stock order soon.

Qty: 1

Add to Cart

**Buy Now** 



Ships from PRIMO PUMPS & FIRE ... PRIMO PUMPS & FIRE ... Sold by

**Details** 

Return policy: Eligible for Return, Refund or Replacement within 30 days of receipt

#### Add a Protection Plan:

- ☐ 3 Year Lawn and Garden **Extended Protection Plan** for \$151.99
- 2-Year Protection for \$89.99

Add to List



Waterway 56FR 5HP Pump 2 SP 2 \$529.99

New (2) from \$1,397.50 & FREE Shipping

Sponsored

Other Sellers on Amazon

\$1,523.60

Add to Cart

& FREE Shipping Sold by: Ohio Supply

> Have one to sell? Sell on Amazon

Buy it with





Total price: \$1,417.48 Add all three to Cart

Some of these items ship sooner than the others. Show details

This item: DuraMAC 1/2HP Booster Pump 115V (20 GPM Max) \$1,397.50

Packet Pg. 196

#### 3.n.b

## Family Owned & Operated since 1939

Cart / \$0.00 0

0



Saarah

search our products

1110 W Lake St, Chicago 312-666-6080

Category: Residential

# A.Y. McDonald DuraMAC Residential Pressure Booster System 1/2HP - 17035R020PC1



Price

Model

\$2200 \$1430

Model: 17035R020PC1

**Save 35%** 

In-Stock. Ships In 1 business day.

Free Shipping!\*

1

Add to cart

Product Questions? Click Here to Ask

Packet Pg. 197